The second phase of SIP-Automated Driving for Universal Services

Research on assessment of the impact of automated driving on society and the economy and on measures to promote deployment

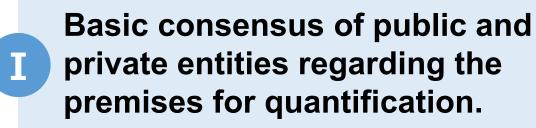
> Report summary version March 2022 The University of Tokyo / Doshisha University

### Purpose

**Purpose of the second phase of SIP-adus project** 

### **Purpose of this study**

Practical development and widespread diffusion of automated vehicles will help to resolve a variety of issues facing society, such as reducing traffic accidents, alleviating traffic congestion, ensuring mobility for vulnerable road users, resolving the shortage of drivers for logistics and transport services, and reducing costs, with the aim of achieving a society in which everyone is able to enjoy a high quality of life.





Quantification of socioeconomic impact of automated driving.



Study of measures to promote automated driving and provision of information to support decision-making.

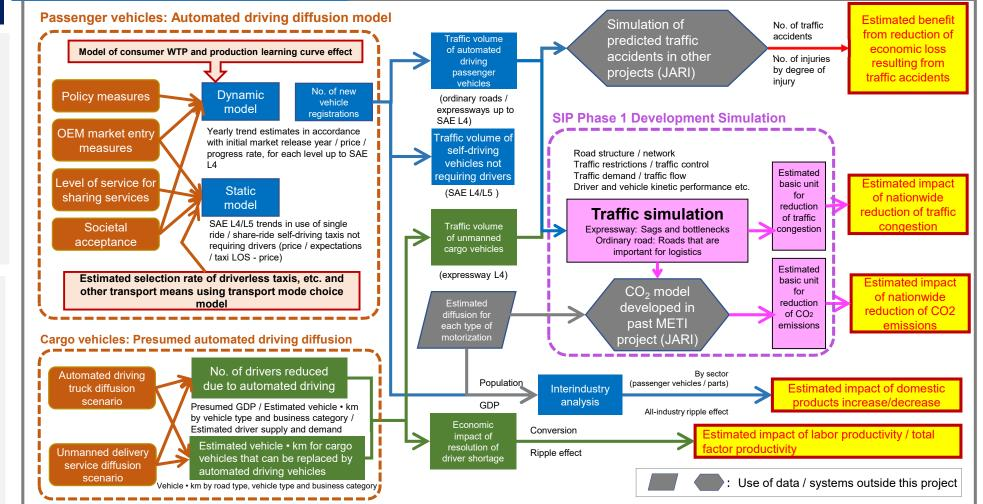
### Approach

Integrated model framework

Past achievements

SIP-Automated Driving Systems Analysis of social and industrial aspects in preparation for advancement and deployment of automated driving systems (FY 2016 - 2017)

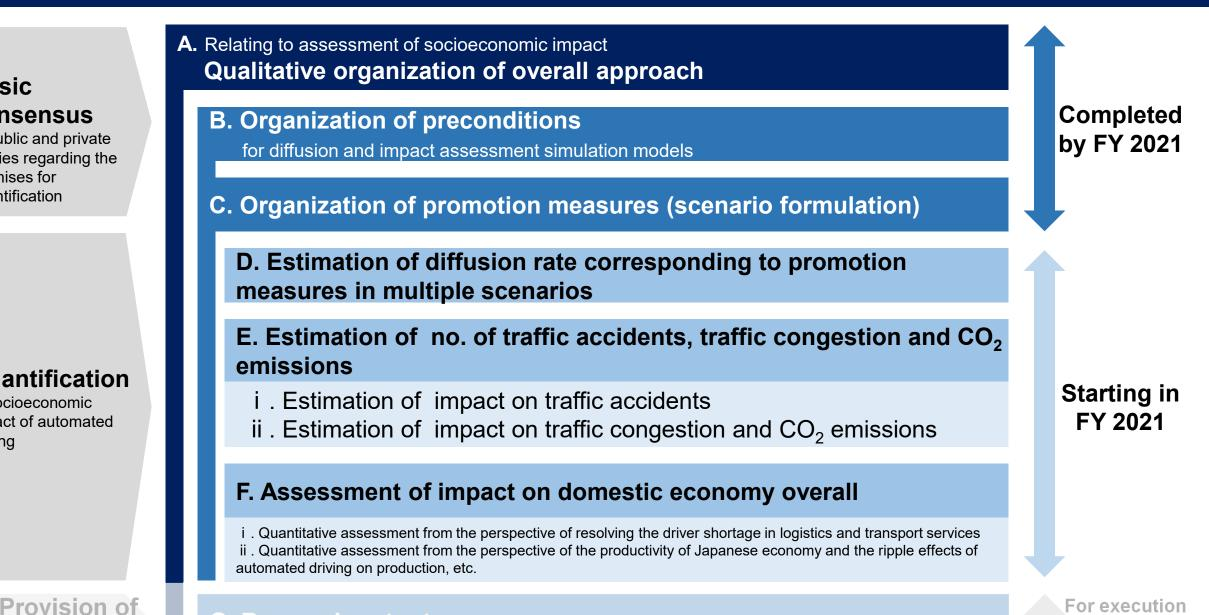
The second phase of SIP-Automated Driving for Universal Services **Study of the Impact of Automated Driving on Reducing Traffic Accidents and on Others** (FY 2018 - 2021)



Use of models constructed in

"Study of the Impact of Automated Driving on Reducing Traffic Accidents and on Others" conducted in previous years (FY 2018-2021)

### **Overview of Research Study**



G. Research output

Basic

consensus

premises for quantification

II

of public and private

entities regarding the

Quantification

of socioeconomic

driving

impact of automated

information

For execution

in FY 2022

### Holding of Discussions

In order to achieve "A. Qualitative organization of overall approach" "B. Organization of preconditions for diffusion and impact prediction simulation models" and "C. Organization of promotion measures (scenario formulation)," discussions were held using the monthly meeting of the Business Promotion Working Group (WG) of SIP-adus. An overview of the discussions is presented below.

Date	Issues									
August 19, 2021	Report at time of commissioning	Project objective, content and methods, schedule and organization								
September 16	Discussion of method and scope of discussions	Premises and approach to discussions, discussion of scope, discussion of outcomes								
October 21	Shared image of success Discussion of premises for calculation (1)	Image of success, discussion of privately owned vehicles x accidents, discussion of privately owned vehicles x congestion								
November 18	Discussion of premises for calculation (2)	Discussion of privately owned vehicles $x CO_2$ emissions, discussion of main road transport $x$ driver shortage, discussion of intraregional transport $x$ driver shortage								
December 16	Discussion of premises for calculation (3)	Premises for diffusion models, premises for calculation of accidents, premises for main road transport, premises for intraregional transport								
January 20, 2022	Discussion of premises for calculation (4)	Premises for diffusion models, premises for calculation of congestion								
February 17	Discussion of premises for calculation (5)	Premises for diffusion models, discussion of CO <sub>2</sub> emissions, economic impact, lifestyle changes								
March 17	Summary of discussions held during fiscal year Sharing of plans for next fiscal year	Reflecting back on discussions held up to now, shared image of research output, future plans								

Note: Discussions through the WG were not sufficiently in-depth with regard to some aspects of the organization of preconditions. Accordingly, more in-depth discussions and exchanges of views were held separately on an individual basis with key figures and relevant entities. The individual discussions were held with OEM automobile companies, automotive journalists, persons in the logistics field, the contractors of other SIP-adus projects, the U. S. Department of Transportation research institute and so on. Separate exchanges of views were also held with German specialists by means of workshops with specialists on Japan-German collaboration.



**Objectives** 

To prepare a rough draft of the overall qualitative objectives for the items to be included in the assessment of the socioeconomic impact of automated driving, as well as the preconditions for the quantitative calculations to be conducted for these items and the highly feasible promotion measures, etc. for which sensitivity analysis will be conducted. The rough draft will be based on the achievements of the previous project and the suggestions expressed by the committee of experts in the previous project.

- The framework for discussions, including the scope of the discussions, the approach to discussions, the main points to be discussed, was discussed and decided in the WG.
  - The discussions needed for the series of projects will be conducted primarily using the WG. However, it was necessary to consider the framework for discussions before detailed discussions regarding each item.
  - It was decided to include lifestyle changes produced by automated driving in the scope of the discussion, along with the diffusion of privately owned vehicles, reduction of traffic accidents, alleviation of traffic congestion and resulting reduction of CO<sub>2</sub> emissions, resolution of the shortage of logistics drivers, and economic impact.
  - Moreover, it was also decided to use the approach of holding discussions from the standpoint of both inputs and outcomes, and to focus on the essential points for analysis rather than the premises for detailed calculation and computational constraints.
- The approach to final research output was also discussed. In addition, it was decided to share achievements
  produced through student education in addition to the initially anticipated communication and content provision at
  academic events and SIP-related events.

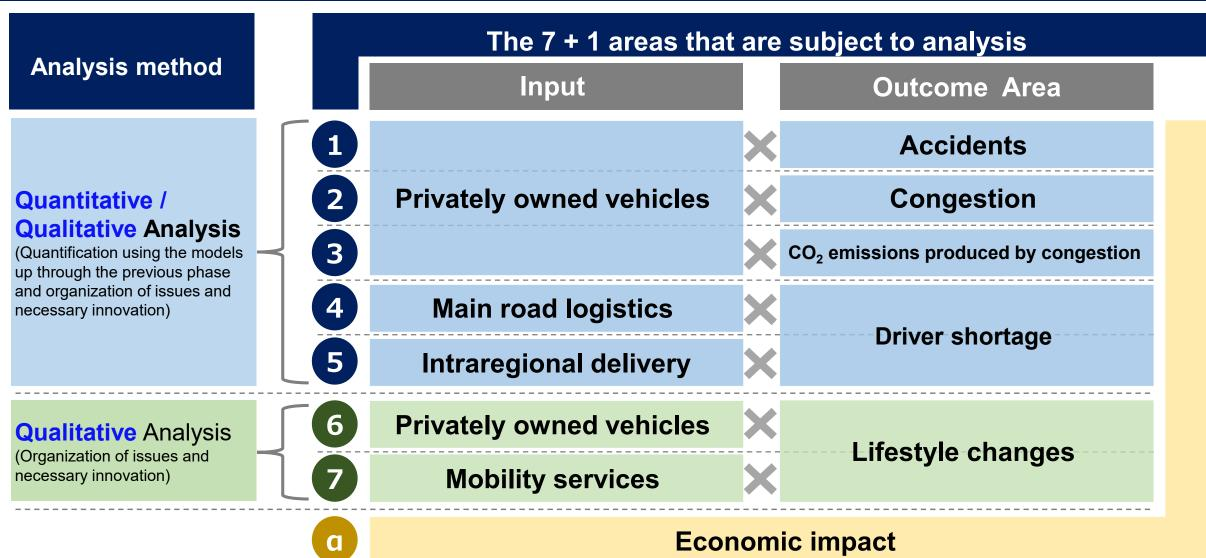
**Overview** 



**Qualitative organization** 

of overall approach

### **Discussion Scopes for the Project**



On the WG discussions, the flame of 7 +  $\alpha$  areas combining input and outcomes was established.

(For the area relating to lifestyle changes, discussions were held in the Mobility Business Innovation Contest (M-BIC) sponsored by the contractors.)



Specialists /

industry

personnel

General

### **External Communication Strategy**

#### Target

#### Persons involved in projects, administration or research relating to mobility, transport, logistics, movement, urban planning etc.

- Persons taking some types of action in individual areas that relates to automated driving.
- Persons not directly involved in the development, introduction and use of automated driving vehicles.
- Persons with no detailed knowledge of, or interest in, automated driving.

### **Overview of communication methods**

- Reporting at academic events or SIP-related events
  - e.g. Reporting of achievements at academic meetings or international conferences.
  - e.g. Reporting of achievements at SIP-adus WS or other SIP-related events

#### • Provision of content at academic events or SIP-related events

- e.g. Provision of content at SIP-adus WS or other SIP-related events
- Provision of information to serve as the basis of policy discussions
- Sharing of achievements through student education
  - e.g. Explanation of project achievements to students through student education by means of the Mobility Business Innovation Contest (M-BIC)
  - e.g. Use of achievements in other research and educational activities
- Provision of information to SIP-sponsored events designed for the general public (tie-ups with the Societal Acceptance team)
  - e.g. Provision of information to serve as the basis for SIP-cafe content creation
  - e.g. Provision of information to serve as the basis for citizen dialogue content creation

External Communication Strategy of research output will also be organized. Content and information will be provided, primarily to specialists and industry personnel.

**Overview** 

Organization of preconditions for diffusion and impact prediction simulation models

### **Objectives and Overview**

Objectives **To achieve a general consensus on the preconditions to be used when estimating various impacts and to also study changes to the preconditions and models as needed,** using the models developed in the previous project, in accordance with the overall objectives organized in "A. Qualitative organization of overall approach relating to the assessment of socioeconomic impact."

- The following points were agreed upon as a result of discussions at the WG and separate detailed discussions with WG members.
  - It was decided to adopt a policy of calculating traffic accidents by linking automated driving functions that have been organized into detailed categories and accidents that can be prevented as a result, and multiplication by both the diffusion rate and the use rate of automated driving.
  - In calculating the reduction of traffic congestion, in general it was decided to follow the content of discussions up to now and prior research, but also to reflect the latest developments and add updates in places. Participants also agreed to use a longer setting for the vehicle interval of automated vehicles than that of existing manually operated vehicles.
  - Participants agreed that data relating to the use rate for functions needed for calculating traffic accidents and traffic congestion will be shared in coordination with the second phase of SIP-adus "Study of strategy formulation and assessment to foster societal acceptance."
  - With regard to calculating the reduction of CO<sub>2</sub> emissions, a shared understanding was reached with regard to the policy of calculating the effect of the reduction of CO<sub>2</sub> emissions resulting from reduced traffic congestion due to changes in driving behavior as a result of automated driving. And that the effect of electrification will be considered only if electrification affects the aforementioned reduction of CO<sub>2</sub> emissions.
  - With regard to calculations relating to resolution of the shortage of **logistics** drivers, a shared understanding was reached regarding the policy of limiting the scope of calculation for this project to main road logistics on expressways. Furthermore, through interviews with key figures, the specific operations envisioned in these calculations were organized.
  - It was decided that the methods in the previous project will be followed with regard to **economic impact**, but the input data will be updated with the most up-to-date data.
  - With regard to "lifestyle changes" which was added as an area of discussion in "A. Qualitative organization of overall approach relating to the assessment of socioeconomic impact," the policy of pursuing separated discussions using the Mobility Business Innovation Contest (M-BIC) sponsored by the contractors was confirmed.

The timing of marketization, price, driving control characteristics and so on for each self-driving vehicle category also constitute one category for "B. Organization of the premises of simulation models for diffusion." However, as the details are noted in "D. Estimated diffusion rate for promotion measures in multiple scenarios," they are omitted in this chapter.

9

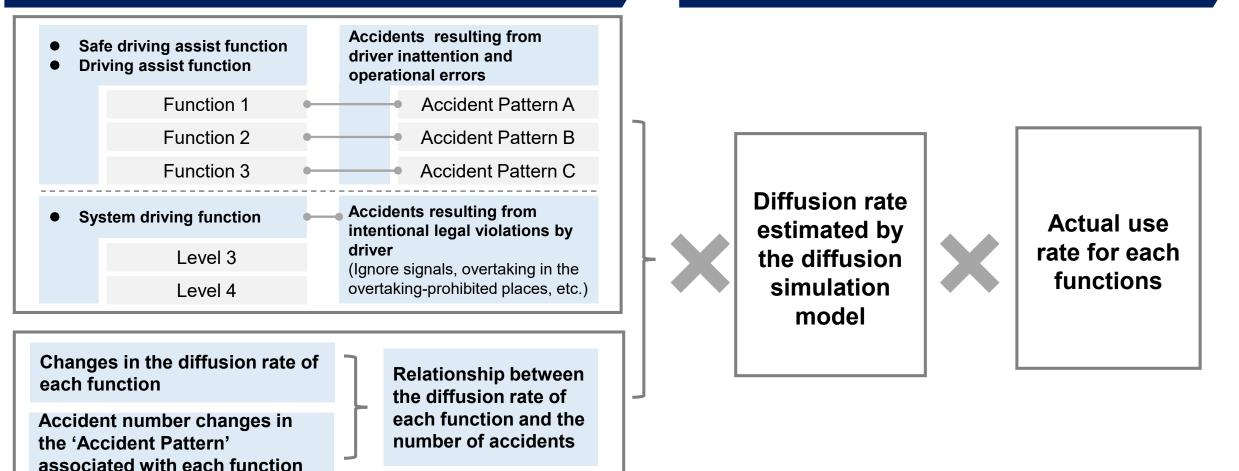


Organization of preconditions for diffusion and impact prediction simulation models

### **Traffic Accidents**

### Linkage of functions that can reduce traffic accidents with accident categories

Calculation of reduction rate taking into account the diffusion rate and use rate



The policy of linking functions including driving safety assist functions to accident patterns and taking into consideration the diffusion rate and use rate of the function to estimate the impact was confirmed.

### **Traffic Congestion**

#### Basic policy

Following the discussions up to now

Reflect the latest situation, and update partially

# The discussions that have been conducted for the past 10 years will be followed. Prior research will be cited as much as possible.

- The impact on congestion of changes in vehicle interval distance due to ACC will be analyzed.
- Vehicle behaviors, such as settings of the time clearances, basically follows previous research.

### Update in accordance with the vehicle / function diffusion models

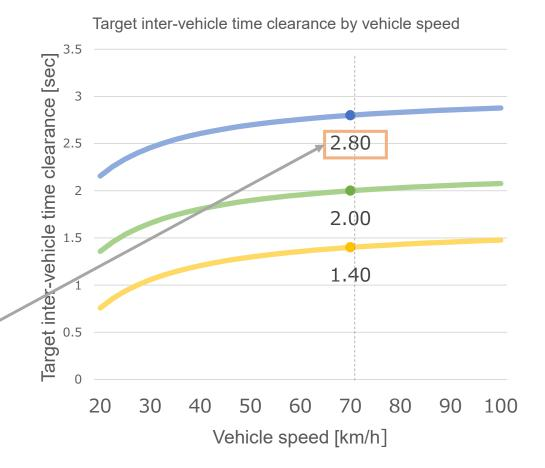
 Vehicle / function diffusion models will be updated based on the discussions of this project.

#### Consideration of use rate

 Information related to function use rate has already been linked from other SIP projects.
 Add a pattern that increase the inter-vehicle time

# clearances It was pointed out that, in the previous phase, the possibility that early automated-driving vehicles have a longer space clearance than manned-driving vehicles due to safety reasons.

#### Example of setting the inter-vehicle time clearance



With regard to congestion, participants agreed that the content of discussions up to now and prior research will be followed, but the latest developments will be reflected, and updates will be added in places.

11

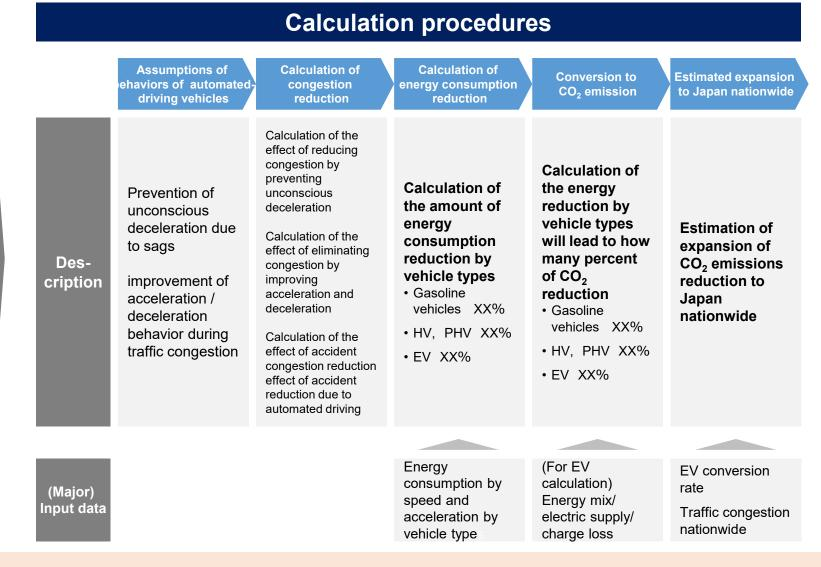
В

Organization of preconditions for diffusion and impact prediction simulation models

### CO<sub>2</sub> Emissions Resulting from Congestion

#### Scope refinement

- Participants agreed to calculate changes in CO<sub>2</sub> emissions resulting from changes in congestion volume, which will be calculated as a part of congestion.
  - Increase or decrease of CO<sub>2</sub> emission throughout the life cycle of automated-driving vehicles, fuel and electricity costs, the impact of EV conversion, changes in traffic demand will not be calculated.
  - However, if EV conversion has an impact on the CO<sub>2</sub> reduction effect described below, only this effect will be considered.
- Participants agreed to further narrow the scope despite the aforementioned changes in CO<sub>2</sub> emissions.
  - The primary focus will be on CO<sub>2</sub> reduction on expressways.
  - The CO<sub>2</sub> reduction effect due to the effect of traffic congestion reduction resulting from the behavioral changes caused by automated driving will be calculated.



Participants agreed to limit the scope when calculating  $CO_2$  emissions resulting from congestion and calculate the reduction in  $CO_2$  emissions resulting from reduced congestion on expressways.



### Main Road Logistics (1/2)

#### **Background situation**

- Needs: Replace trucks on long-distance sections with large volume of cargo with unmanned vehicles
  - The adverse working environment for long-haul truck drivers (e.g. not being able to go home every day) has led to the driver shortage. Meanwhile, it is comparatively easy to attract drivers for sectors that are close to intraregional delivery.
  - Tokutsumi (special consolidated freight carrier) route vehicles could be replaced with unmanned vehicles.
- Infrastructure construction: There is comparatively little difficulty in introducing unmanned operation in sectors with shoulders as emergency evacuation areas.
- For the time being, it is assumed that human workers are expected to be required for freight operation in the warehouses.
  - Even now, there are many places where the drivers handle freight operations in the warehouse.
  - There is a trend to accelerate the matching of cargos and trucks to avoid empty transportation. Based on that premise, in the future one truck will have to handle freight operations in many places, and it is highly possible that it will be difficult to handle everything automatically.
- For the time being, logistics facilities that currently exist will need to be used.
  - In the future, it may be possible to use logistics facilities that are linked directly to vehicle-only roads. However, it will take a long time to transfer all functions to such facilities.

### Assumptions for calculation

- Vehicle-only expressways connecting major cities (not including urban expressways) will be given priority for conversion to unmanned operation.
  - First, prioritize the development between Tokyo-Nagoya and Nagoya-Osaka, except for areas with poor shoulders such as the Metropolitan Expressway.
  - After that, the area centering on motorways between metropolitan cities will be gradually expanded.
- For the time being, unmanned operation will be provided only on vehicle-only expressways, and calculations will not be conducted for placement on ordinary roads.
  - The presumption is that facilities for changing between unmanned and manned operation that are linked directly to vehicle-only expressways will be constructed.
  - For the time being, it is assumed that the facilities will be those that are comparatively small in scale, such as driver boarding locations and platoon driving docking stations. In the future, these can be provided with warehousing functions.

With regard to main road logistics, the needs of logistics companies and other background circumstances will be organized based on interviews, in order to derive hypotheses for calculation based on this information.

Organization of preconditions for diffusion and impact prediction simulation models

### Main Road Logistics (2/2)

#### **Background situation**

- Private trucks are more numerous in terms of the number of trucks owned, but **commercial trucks are more numerous in terms of kilometers traveled**.
- The greatest need for unmanned vehicles is on the part of companies that operate vehicles on regular routes.
- In the current configuration, vehicles are only profitable if they have been operated for as long as possible after amortization is complete. There is little need to replace vehicles with the latest models after a short period of time.
- Conversely, to a certain extent subsidies can be anticipated for replacing vehicles with carbon neutral vehicles, so some elements exist that can promote vehicle replacement purchases.
- It is possible that small-scale companies may be integrated with one another or form groups.
  - Approximately 90% of logistics companies are small companies. Even now, the inefficiency of small-scale companies is a problem.
  - If we assume that transport will include some unmanned operation sectors, it is difficult to believe that a trip will be completed entirely by a single small-scale company. It is very possible that, for example, a large company will conduct transport operations by grouping together small-scale companies.

### Assumptions for calculation

• Calculations will be conducted for **commercial trucks**.

- The premise is that there will be subsidies or tax incentives for replacement with the latest models.
- A diffusion curve will be prepared for replacement of 75% of commercial main road transport trucks operating in permitted unmanned operation sectors with vehicles capable of unmanned operation by 2050 (after calculation, the results will be submitted to the WG).

• Companies that own vehicles eligible for replacement are presumed to be those with the capacity to conduct vehicle replacement purchasing.

With regard to main road logistics, the needs of logistics companies and other background circumstances will be organized based on interviews, in order to derive hypotheses for calculation based on this information.

Organization of preconditions for diffusion and impact prediction simulation models

### **Intraregional Delivery**

#### **Background Situation**

- It would be difficult to automate cargo handling even in 35 -50 years.
- Matchings between freights and trucks will be further promoted compared to trunk transportation. It is expected that the variation of freight operations will increase.
- In the case of regional delivery, the delivery destinations are not logistics company facilities. The greatest issue is whether the delivery destinations will be able to accommodate unmanned transport shipments. Delivery destinations and delivered cargo will vary in size.
- Unmanned operation / delivery may be considered in in-company transportation, and as upstream as possible in the supply chain. However, this may be <u>less</u> <u>than 10%</u> of the total

This will be implemented in situations where it is needed, but the impact is judged to be small from the perspective of social impact in Japan as a whole.

Policy

- While keeping the purpose of solving the labor shortage, we should think of a method to enable various people to conduct delivery work, rather than dealing with unmanned operation.
  - Focusing on how to support humans (e.g. power assist suit, support vehicles, etc. to enable even senior citizens to conduct transport operations.)
  - Consider delivery robots only at the places where human drivers cannot handle

This will be implemented in areas where it is needed, but the impact is judged to be small from the perspective of social impact in Japan as a whole.

Two approaches to resolving the driver shortage



Unmanned vehicles (logistics services using Level 4 unmanned vehicles)



Increasing the number of drivers (Level 2, 3 driver assist)

Automated-driving technology can contribute to either approach

For intraregional delivery, participants agreed to focus on providing operational support using automated driving technologies rather than unmanned operation.

Β

### **Economic Impact**

D	irect impact	Indirectly affected industries							
Change in transportation condition	Accidents	<ul> <li>Damage and injury response: Vehicle maintenance, insurance, medical care, lawyers</li> <li>Regulations etc.: Police, court</li> </ul>							
	<b>Congestion &amp; Environment</b>	• -							
	Movement of goods (Logistics)	<ul> <li>Main road logistics: Material / product transportation</li> <li>Intraregional Delivery: Package delivery service</li> <li>Current scope of productivity analysis (quantitative assessment from the standpoint of resolving the driver shortage in logistics operations is converted to productivity)</li> </ul>							
Change in transportation demand	Movement of people (Travel behavior)	<ul> <li>New transportation demand: Public transport, retail, education, real estate</li> <li>In-car time utilization: Retail, advertising, digital media</li> </ul>							
Ginano	Other than the movement of goods and people (vehicles themselves, etc.)	<ul> <li>Movement automation: agriculture, real estate management, security</li> <li>Spatial movement: nursing, medical care</li> </ul>							
Supplier	Vehicle & Vehicle Operation	<ul> <li>Hardware: Automobile manufacturing, sensors, communications equipment Software: System, IT</li> <li>Software: System, IT</li> </ul>							
change	Infrastructure	<ul> <li>Public infrastructure: Road maintenance, communications infrastructure, electricity transmission</li> <li>Private infrastructure: Parking lot, gas station</li> </ul>							

The scope of analysis and method to be used to assess economic impact will be finalized upon submission.

Objectives

To organize highly feasible policies, etc. for promoting self-driving vehicles at individual ministries and agencies, private companies etc. and reach general consensus with the WG and so on, in accordance with the overall policy noted in "A. Qualitative organization of overall approach relating to the assessment of socioeconomic impact," set the objective to formulate multiple scenarios for estimation and sensitivity analysis scheduled to be implemented in FY 2022.

As a result of the discussions at the WG, it was decided to adopt a policy of establishing "without cases," "backcast cases," "base scenarios," "promotion scenarios," and "breakthrough cases" as scenarios/cases for conducting sensitivity analyses. The results of these analyses will be compared to derive a message for external communications.
 The scenarios relating to traffic accidents, traffic congestion and the resulting CO<sub>2</sub> emissions as well as logistics were prepared in accordance with the aforementioned policy, and a tentative plan was submitted to the WG. Furthermore, participants shared the policy of working to refine this tentative plan while continuing to pursue model calculations.

Organization of promotion measures (scenario formulation)

### **Definitions of Cases / Scenarios**

A "scenario" is defined as a sensitivity analysis of diffusion promotion measures based on a diffusion simulation; and a "case" is defined as qualitative analysis and examples.

		Definition	Sample Message				
Without cases		<ul> <li>Introduce functions if introduction of them is mandatory; not introduce if introduction is not mandatory.</li> </ul>	<ul> <li>Mandated AEB will continue to be provided in vehicles for which it is mandated.</li> </ul>				
Backcast cases (Multiple Patterns)		<ul> <li>Draw multiple patterns of the ideal future and back-calculate the diffusion of functions necessary to realize that future</li> <li>This is an assumption at a certain point in the future; calculations are not performed in chronological order.</li> </ul>	<ul> <li>If the goal is to reduce accidents by 90%, for instance, the diffusion rate of vehicles equipped with XX function must be XX%.</li> </ul>				
Scenarios from the	Base Scenario	<ul> <li>Driving safety assist functions and automated driving functions are introduced at the most feasible introduction speed that can be currently ed from the perspective of vehicle suppliers.</li> </ul>	<ul> <li>On the other hand, if it diffuses in the current market, the reduction rate for 50 years will be only XX%, resulting in a huge gap as compared to the "backcast" case.</li> </ul>				
viewpoint of diffusi- on	Diffusion Promotion Scenario	<ul> <li>Promotional measures that can be promoted by government decisions         <ul> <li>(due to tax / subsidy) Change of selling price / early launch of sales</li> <li>(due to regulation / deregulation) Mandatory &amp; Review of legal system and administrative jurisdiction</li> <li>(Logistics related) Promotion of infrastructure development</li> </ul> </li> </ul>	<ul> <li>If XX function can be diffused and expanded to XX% by making it mandatory by XX, this effect can be expanded to XX%.</li> </ul>				
Breakthrough cases		<ul> <li>Significant changes in the socio-economic environment         <ul> <li>e.g. Changes in social norms</li> <li>e.g. Technological and institutional innovation (technological innovation accompanying the progress of VR and AI, etc.)</li> <li>E.g. Changes in driving operation such as low speed driving</li> </ul> </li> </ul>	<ul> <li>Furthermore, innovations such as XX and XX can be considered as method and situation changes for more closely approaching the "backcast" case.</li> </ul>				

Case / scenario definitions will continue to be improved in order to visualize impact while incorporating views from the WG.

Objectives

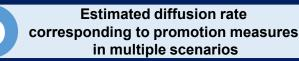
To revise the diffusion simulation models developed in the previous project, in accordance with the organization of preconditions for study of various impacts and diffusion measures, etc. Additionally, to use the revised models to estimate the number of vehicles diffused, etc., taking into consideration new sales and replacement of old vehicles, for each passenger vehicle automated driving function and vehicle type category, in order to analyze the impact of promotion measures and conduct a sensitivity analysis for important parameters.

 In FY 2021, for the purpose of model revision, model preconditions, model revision points and revision methods were studied, such as the automated-driving vehicle categorization methods to be used for diffusion simulation models.

## • Review the types of automated-driving vehicles (automated-driving vehicle category) of the diffusion simulation model developed in the previous project and set a new category

• In order to revise the diffusion simulation models using this new automated-driving vehicle category, it is necessary to reconstruct the consumer automated-driving vehicle category selection model. Therefore, in FY 2021, we designed the consumer questionnaire survey.

**Overview** 



Diffusion of Private Cars: Detailed Function List

### Tentative category in the previous project

Category	expressways	Ordinary roads							
C0	Below SAE Lv.1 <sup>1</sup>	Below SAE Lv.1 <sup>1</sup>							
C1	<b>SAE Lv.1</b> Driver Assistance	SAE Lv.1							
C2	<b>SAE Lv.2</b> Partial driving automation	SAE Lv.1							
C3	<b>SAE Lv.3</b> Conditional driving automation	SAE Lv.2							
C4	<b>SAE Lv.4</b> High driving automation	SAE Lv.3 on the main roads							
C5	<b>SAE Lv.4</b> High driving automation	<b>SAE Lv.4</b> on the main roads							
<b>C</b> 6	SAE Lv.4 / 5 Equivalent Full driving automation								

#### Functions classifications proposed in this project

	Restricted acceleration in the event of an accelerator pedal / brake pedal error						
	Lane departure warning						
Driving		Inter-vel	nicle distance warning				
safety		Vehicle	(1) Short distance ahead				
		Target	(2) Omnidirectional long distance				
assist	AEB <sup>2</sup>	Pedestrian	(1) Pedestrian				
		& bicycle	(2) Crossing bicycle				
		Target	(3) Omnidirectional long-distance				
			bicycle				
	Δ	CC <sup>2</sup>	(1) Vehicle-only roads				
			(2) Ordinary roads				
Driving		AS <sup>2</sup>	(1) Vehicle-only roads				
assist	LN	AS	(2) Ordinary roads				
	Lane	change	(1) Vehicle-only roads				
	assist		(2) Ordinary roads				
	System	a driving	(1) Vehicle-only roads during congestion				
System	-	n driving	(2) Vehicle-only roads				
System	Lv.3		(3) Ordinary roads				
driving	Systen	n driving	(1) Vehicle-only roads				
	-	.v.4	(2) Ordinary roads				

Note 1: Category C1 vehicles are equipped with collision damage reduction brakes, acceleration reduction system in the event of accelerator pedal / brake pedal errors, lane departure warning system and vehicle interval distance warning system. Here levels beneath C1 are described as "Below Level 1." Note 2: AEB: Autonomous Emergency Braking (indicating a collision damage reduction brake). ACC: Adaptable Cruise Control. LKAS: Lane Keep Assist System.

#### **Regardless of SAE level, detailed functions were set suitable for impact calculation**

**Estimated diffusion rate** corresponding to promotion measures in multiple scenarios

### **Function Details (1/3)** Driving Safety Assist

					Driving safety assist functions							
		Restricted	Lane	Inter-	AEI	<b>AEB</b> (vehicle target)		<b>AEB</b> (pedestrian & bicycle target)				
-		acceleration in the event of an accelerator pedal / brake pedal error	departure warning	vehicle distance warning	(1) Short distance ahead	(2) Omnidirectional long distance	(1) Pedestrian	(2) Crossing bicycle	Omn	(3) iidirectional long distance bicycle		
Functions and activation scenarios categorized according to difficulty level of technology	Activation scenarios	stopped, the accelerator pedal is suspected to be mistakenly operated, and	When vehicle has departed the lane or has come close to doing so	with the vehicle in front		<ul> <li>When a vehicle is turning right and there is a high likelihood of a collision with a vehicle coming from the other direction</li> <li>When there is a high possibility of a collision with a pedestrian</li> </ul>		possibility of a collision with a bicycle	is a a collision with a bicycle coming from a distance (e.g. collision with a bicycle running in the oncoming lane when turning right, collision with a bicycle coming in the front, entanglement when turning left) - When there is a high possibility o sing in a side impact collision at the time			
	Function	Engine power control and brake control	Driver warni	ng	Automatio	Automatically control the braking device						
Assuming a reasonable installation start time	Time to start installing in mass- market vehicles (Mass-market vehicles: Model of about 3 million yen without options)	Already realized	Already realized	Already realized	Already realized	Already realized	Already realized	Already rea	alized	2025		
	Timing for making mandatory	-	-	-	After FY2021	-	After FY2021	After FY2024	4	-		

Functions and activation scenarios are categorized in detail based on the difficulty level of the technology and the scope of impact (contractor interpretation based on interviews).

### Function Details (2/3) Driving Assist

 $\checkmark$  : Expected to be activated

- : Outside ODD

• Note 1: Sidewalks and vehicle lanes are clearly separated by fences and plants, etc. However, it will be a mixed space at intersections and at left or right turnings. • Note 2: Vehicle flow at normal speed. • Note 3: Stand-alone activation without using dynamic maps or V2X.

22

								Driving	assist fur	nctions		
					ACC <sup>3</sup>				LK	AS <sup>3</sup>	Lane change assist <sup>3</sup>	
						<b>(1)</b> Vehicle-only road	<b>(2)</b> Ordinary road without signal recognition	<b>(3)</b> Ordinary road with signal recognition	<b>(1)</b> Vehicle-only road	<b>(2)</b> Ordinary road	<b>(1)</b> Vehicle-only road	<b>(2)</b> Ordinary road
					Congestion	~	$\checkmark$	✓	~	~	~	$\checkmark$
			Vehicle-only road	On the main line	Non- congestion <sup>2</sup>	~	V	~	~	$\checkmark$	~	~
Presumed				On-ramps and off-ramps (when going straight)	-	~	V	~	~	$\checkmark$	~	~
appropriate ODD	$\left( \right)$	Road Classification		On-ramps and off-ramps (when merging or diverging)	-	-	V	~	-	-	~	~
patterns				Toll booth	-	-	-	-	-	-	-	-
			In r	est area / parking area	-	-	-	-	-	-	-	-
		Congestion situation	Ordinary road	When going straight (Other than signalized intersections)	Congestion	-	~	✓	-	~	-	✓
		Situation			Non- congestion <sup>2</sup>	-	V	~	-	V	-	~
			(Main road) <sup>1</sup>	When going straight (At signalized intersections)	-	-	-	~	-	-	-	-
				When turning	-	-	-	-	-	-	-	-
Assuming a			Ordinary road (Other than main road)			-	-	-	-	-	-	-
reasonable installation start time		Time to start installing in mass-market vehicles (Mass-market vehicles: Model of about 3 million yen without options)				Already realized	2025	30	Already realized	25	25	30

ACC for ordinary roads on which no signal recognition is available is theoretically possible as a function, but may actually increase danger, so not studied in this project.

Functions and activation scenarios will be categorized in detail based on the difficulty level of the technology and the scope of impact (contractor interpretation based on interviews)

**Estimated diffusion rate** corresponding to promotion measures in multiple scenarios

### Function Details (3/3) System Driving

23

 $\checkmark$  : Expected to be activated - : Outside ODD

• Note 1: Evacuation spaces where vehicles can stop in the event of an emergency (road shoulder, etc.) have been constructed. Driving is possible only in the lane adjacent to the evacuation space. • Note 2: Sidewalks and vehicle lanes are clearly separated by fences and plants, etc. However, it will be a mixed space at intersections and at left or right turnings. In addition, pedestrians and bicycles are prohibited from entering the lane. On this road, when the system is driving, accidents caused by the entry of pedestrians will not result in vehicle negligence. ● Note 3: Vehicle flow at normal speed.

			System driving functions									
							System (Lv.3 equ		System driving (Lv.4 equivalent)			
						(1) Vehicle-only road during congestion	(2) Vehicle-only road	(3) Ordinary road during congestion	(4) Ordinary road	(1) Vehicle-only road	(2) Ordinary road	
					Congestion	$\checkmark$	$\checkmark$	✓	~	✓	~	
			Vehicle-only road	On the main line	Non- congestion <sup>2</sup>	-	V	~	V	V	~	
Presumed appropriate				On-ramps and off-ramps (when going straight)	-	-	~	V	$\checkmark$	~	~	
ODD patterns		Road		On-ramps and off-ramps (when merging or diverging)	-	-	-	V	~	-	~	
patterns	С	Classification		Toll booth	-	-	-	-	-	-	~	
		• Congestion situation	In Serv	In Service area / parking area		-	-	-	-	-	-	
			Ordinary road (Main road) 1	When going straight	Congestion	-	-	✓	~	-	~	
		Situation		(Other than signalized intersections)	Non- congestion <sup>2</sup>	-	-	-	V	-	~	
				When going straight (At signalized intersections)	-	-	-	-	~	-	~	
				When turning	-	-	-	-	$\checkmark$	-	~	
Assuming a			(Ot	Ordinary road her than main road)	-	-	-	-	-	-	-	
reasonable installation start time	(№			talling in mass-market vehic del of about 3 million yen wit		2025	30	35	40	35	? (45)	

Level 3 only when there is a congestion on an ordinary road.

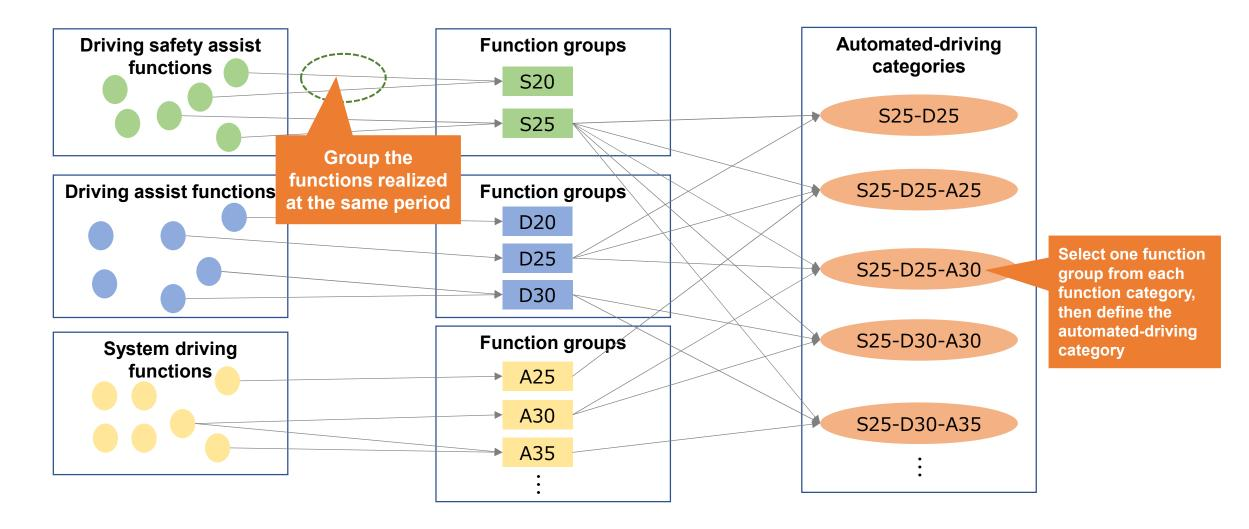
Since it has a possibility not to be released as a product because it is not attractive, it will not be considered in this project.

Functions and activation scenarios will be categorized in detail based on the difficulty level of the technology and the scope of impact (contractor interpretation based on interviews)

Estimated diffusion rate corresponding to promotion measures in multiple scenarios

# Establishment of Automated Driving Categories

- (1) Technologies will be divided into three categories: driving safety assist functions, driving assist functions and system driving functions.
- (2) Within each category, functions that can be achieved during the same five-year time period will be grouped together.
- (3) From each of the three categories, each function group will be selected and automated driving categories will be defined as combinations of functions that can make up a vehicle.



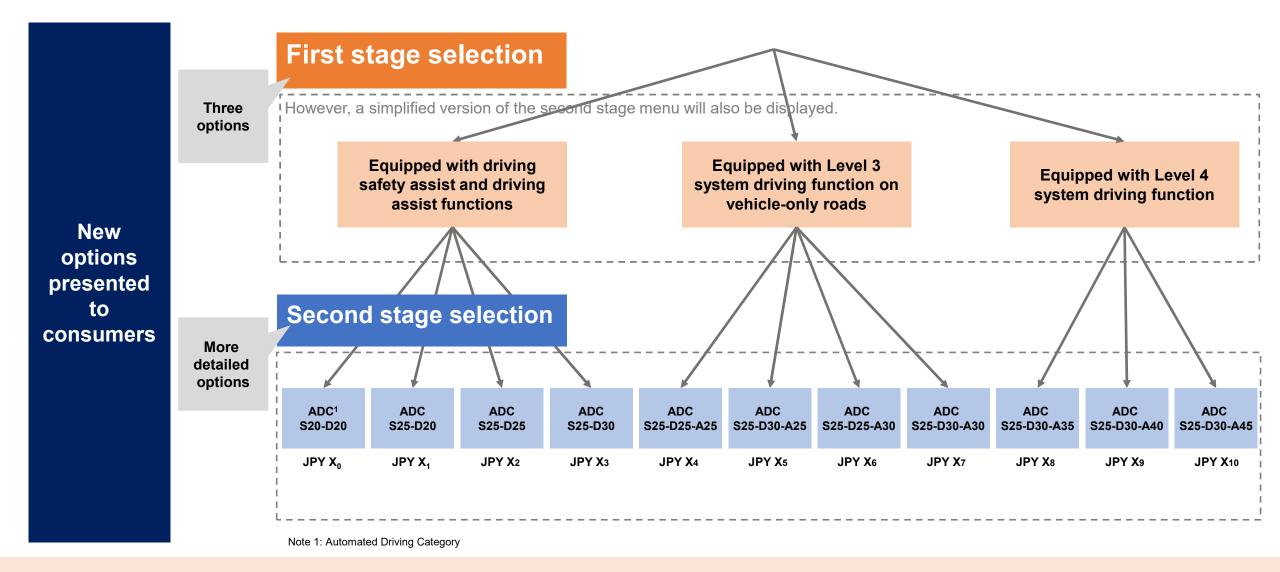
### Correspondence of Automated Driving Categories and Detailed Functions

		Driving sa	fety assist		Driving assist	t						
		S20	S25	D20	D25	D30	A25	A30	A35	A40	A45	
		Forward short distance sensing	Omnidirec- tional long distance sensing	Vehicle-only road ACC, LKAS	Vehicle-only road ACC, Lane change assist, Ordinary road LKAS	road ACC,	road during congestion	Vehicle-only road Lv.3	Vehicle-only road Lv.4	Vehicle-only road Lv.4 Ordinary road Lv.3	Ordinary road Lv.4	Time of market entry
	S20-D20 (Base)	$\checkmark$		~								Existing
	S25-D20	$\checkmark$	~	~								2025
	S25-D25	$\checkmark$	~	~	~							2025
	S25-D30	$\checkmark$	~	<ul> <li>✓</li> </ul>	~	~						2030
Ca	S25-D25-A25	$\checkmark$	~	~	~		~					2025
Category	S25-D25-A30	$\checkmark$	~	~	~		~	~				2030
ory	S25-D30-A25	$\checkmark$	~	~	~	~	~					2030
	S25-D30-A30	$\checkmark$	~	~	V	V	~	~				2030
	S25-D30-A35	$\checkmark$	~	~	~	V	~	~	~			2035
	S25-D30-A40	$\checkmark$	~	~	~	~	~	~	~	~		2040
	S25-D30-A45	$\checkmark$	~	~	~	~	~	~	~	~	$\checkmark$	? (2045)

Note 1: The basic model to be equipped with automated driving category functions is expected to be a model that sells for approximately JPY 3 million.

Note 2: In addition to the 11 categories shown in this table, there are also "S20" vehicles without driving safety assist, and vehicles without driving assist functions, for a total of 13 automatic vehicle categories.

# The function groups that have been defined will be combined to organize and consolidate automated driving categories.

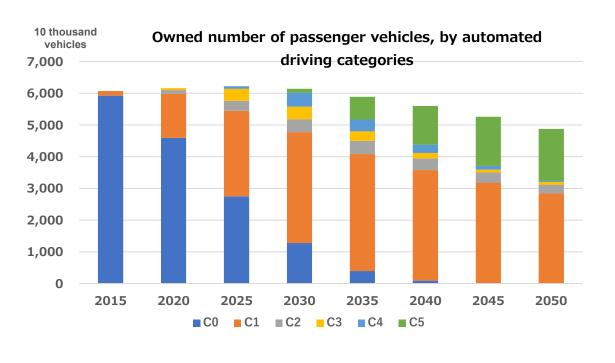


Design consumer questionnaires based on summarized automated-driving car categories

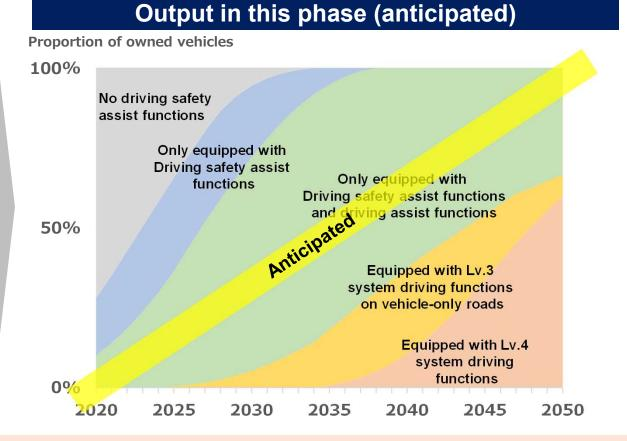


The results of selection of the three options in the first stage will be used to prepare the external communications. (The results of the second stage selection will be used to calculate accidents, congestion, CO<sub>2</sub> emissions etc.)

#### Output of the previous phase



Source: The second phase of SIP-Automated Driving for Universal Services Study of the Impact of Automated Driving on Reducing Traffic Accidents and on Others Report Summary Version



Research outcomes will be organized into categories that are intuitive and easily understandable even to people on the outside, in preparation for external communications. Behind the scenes, these will be linked to detailed functions that are directly connected to calculation of traffic accidents, traffic congestion and CO<sub>2</sub> emissions.



28

### Objectives

**To estimate each type of impact** based on the content organized in "A. Qualitative organization of overall approach relating to the assessment of socioeconomic impact" through "D. Estimated diffusion rate corresponding to promotion measures in multiple scenarios" and make it the input for "G. Research output" scheduled to be conducted in FY 2022.

- For "i. Estimated impact on traffic accidents," the calculation policy was noted in "B. Organization of preconditions for diffusion and impact prediction simulation models," so the report will be omitted from this chapter.
- For "ii. Estimated impact on traffic congestion and CO<sub>2</sub> emissions," calculations are planned to be conducted in FY 2022, so the report for this fiscal year will consist primarily of a report on the preparation of the environment for calculation.
- Impacts on traffic congestion that should be assessed and can be suitably assessed will be identified, based on the preconditions for the behavioral characteristics, etc. of self-driving vehicles due to technical innovation, which were organized in "B. Organization of preconditions for diffusion and impact prediction simulation models." Subsequently, the models developed in the previous project will be used to estimate the impact of the reduction in traffic congestion nationwide and the impact of the resulting reduction in CO<sub>2</sub> emissions.
  - Each estimate will be implemented in accordance with the multiple promotion measure, etc. scenarios formulated in "C. Organization of promotion measures (scenario formulation)" and using the self-driving vehicle diffusion rate estimated by means of the models reported in "D. Estimated diffusion rate corresponding to promotion measures in multiple scenarios," and a sensitivity analysis will be conducted for the presence or absence of promotion measures, etc.

### **Environment for Calculation**

#### Simulator selection

MicroAVENUE (by i-Transport Lab. Co., Ltd.), which has used to assess impact in previous SIP-adus projects, was selected.

### **Creation of simulation data**

- The data is created assuming a section where typical sag congestion occurs frequently in intercity expressways.
- Following the previous years, we created two types of data sets with a two-lane section and a three-lane section, where the conditions for the occurrence of traffic congestion are considered to be different.

#### Section with 3 lanes in each direction

- The target was a sector measuring approximately 16 km on the Tomei Expressway outbound lanes starting before the Yokohama Aoba IC and extending to just before the Ebina SA. In the simulation, the deceleration component in the uphill sector with a 2.5% uphill grade starting from the Yamato Sag was considered.
- The traffic volume was presumed to be that for a weekday in October, held in the Road Transport Census as well to constitute average traffic conditions.(24 hours from 4:00 a.m. Thursday, October 19, 2017 to 4:00 a.m. of the following day, the target of the previous case study)



#### Section with 2 lanes in each direction

- The target was a sector measuring approximately 5 km on the inbound lanes of the Kan'etsu Expressway on either side of the Shibugawa-Ikaho IC. In this sector, the deceleration component in the uphill sector from the Shibugawa-Ikaho IC where the sag causes congestion was considered.
- For the traffic volume, a day on which congestion actually occurred due to heavy traffic in the area near the target sector was selected. (24 hours from 4:00 a.m. Sunday, March 4, 2018 to 4:00 a.m. of the following day, the target of the previous case study)



Map source: Prepared by contractor based on map from Geospatial Information Authority of Japan.



30

Objectives

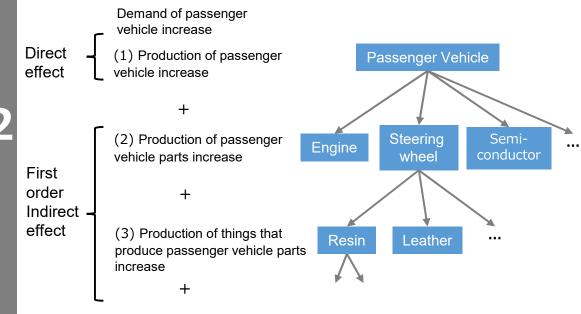
**To estimate each type of impact** based on the content organized in "A. Qualitative organization of overall approach relating to the assessment of socioeconomic impact" through "D. Estimated diffusion rate corresponding to promotion measures in multiple scenarios" and make it the input for "G. Research output" scheduled to be conducted in FY 2022.

- For "i. Quantitative assessment from the perspective of resolving the driver shortage in logistics and transport services," the calculation policy was noted in "B. Organization of preconditions for diffusion and impact prediction simulation models," so the report will be omitted from this chapter.
- For "ii. Quantitative assessment from the perspective of the productivity of Japanese economy and the ripple effects of automated driving on production, etc.," calculations are planned to be conducted in FY 2022, so the report for this fiscal year will consist primarily of an overview of calculations.
- Overview
- The method developed in the previous project will be followed. Specifically, the shift to self-driving vehicles and the change in parts due to electrification will be estimated, and then interindustry tables will be used to estimate the impact of the parts change on domestic products and employment in the automotive industry and Japanese industry overall.
- Although the estimation method will follow the method used in the previous project, input data will be updated to make the data consistent with "A. Qualitative organization of overall approach relating to the assessment of socioeconomic impact" through "E. Estimated no. of traffic accidents, traffic congestion and CO<sub>2</sub> emissions" (calculations are expected to be conducted in FY 2022).

### Approach to Analysis of Economic Ripple Effect

- Necessary parts will be estimated based on "what functions should a vehicle in a certain automated driving category be equipped with?"
- The vehicle part configuration for base model parts will be estimated based on the FY 2016 Updated Input-Output Tables.
- The economic ripple effect will be estimated, taking into consideration indirect impacts.

#### Approach to economic ripple effect

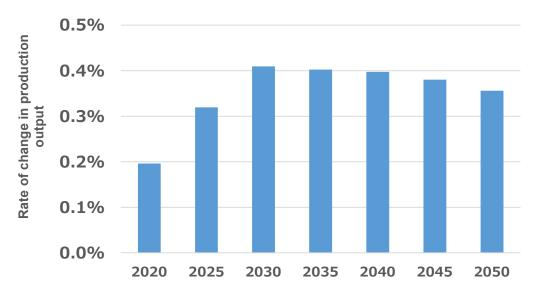


...

#### **Anticipated Results**

Based on the number of new vehicles registered for each automated driving category in the results of the diffusion simulation for each scenario, the impact on domestic products and employment in the automobile industry and Japanese industry overall will be estimated.

#### Changes in domestic products due to shift to automated driving vehicles and electrification (as compared to 2015 and the results of trial calculation in the previous project)



Note 1: Direct effect + First order indirect effect

Note 2: The effect of changes in production volume was not included. Only the effects of automated driving and electrification was presented

Research on assessment of the impact of automated driving on society and the economy and on measures to promote deployment



This report documents the results of Crossministerial Strategic Innovation Promotion Program (SIP) 2nd Phase, Automated Driving for Universal Services (SIP-adus, NEDO management number: JPNP18012) that was implemented by the Cabinet Office and was served by the New Energy and Industrial Technology Development Organization (NEDO) as a secretariat.