

SIP-adus Workshop2019 Dynamic Map

## High Definition 3D Map

## Activities for Data Maintenance Solution

November 13<sup>th</sup>, 2019

Dynamic Map Platform Co., Ltd.





## "Remodeling of the earth "

### Deliver 3S to the Society through our 3D Digital Data : <u>SAFETY</u> • <u>SAVING</u> • <u>SEAMLESS</u>



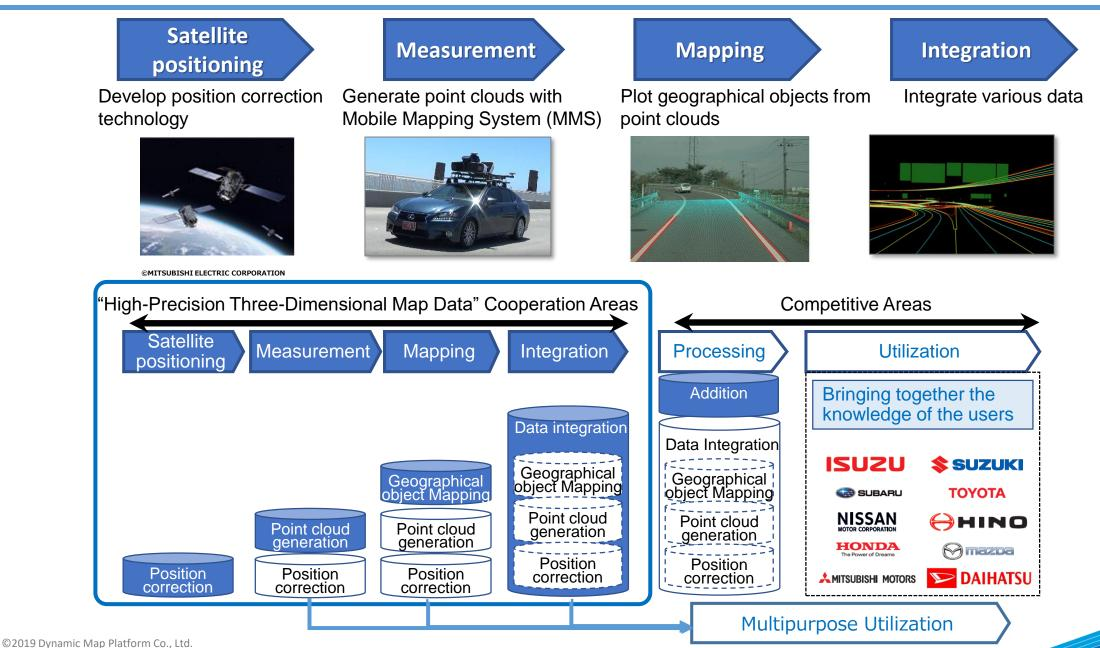
US-101 Silicon Valley, California, U.S.A. Multipurpose though deliver to Automotive



Provide High Definition 3D Map by utilizing satellite for high precision positioning and measurement.

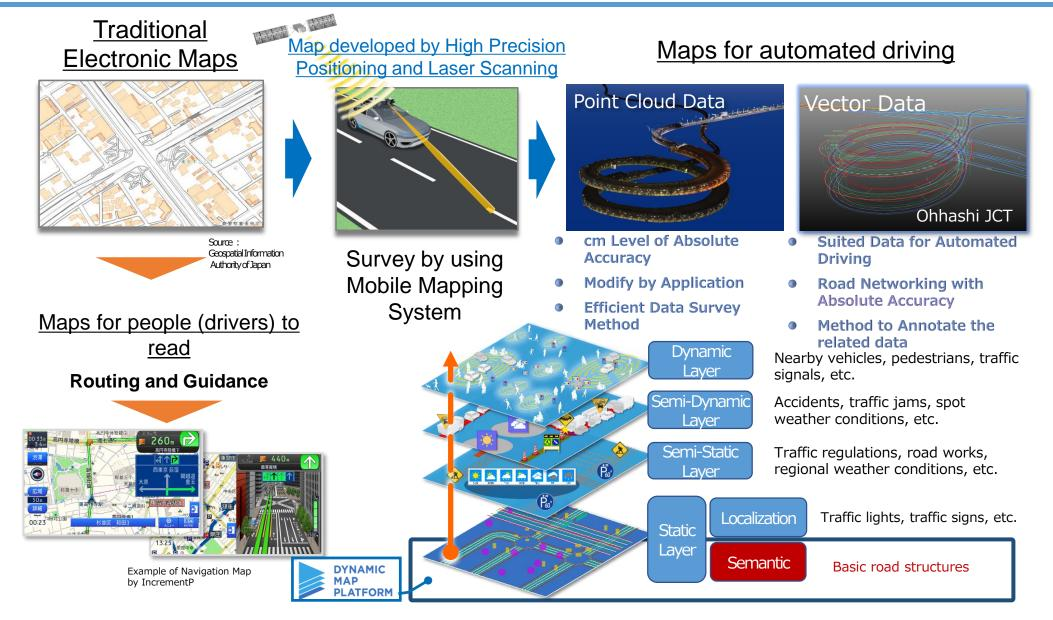


#### **Our Business Area**





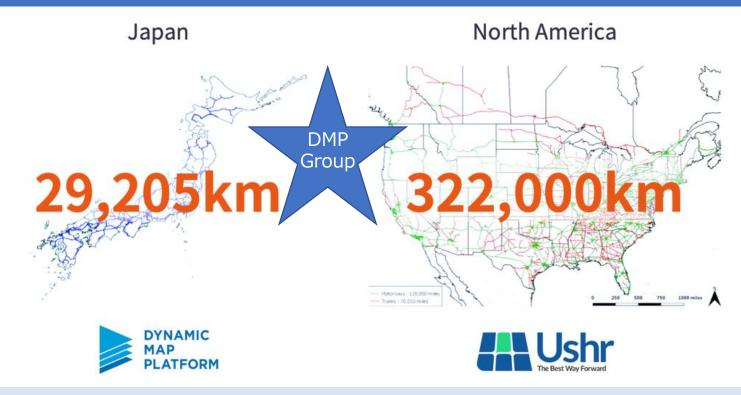
#### **HD-Map Data Characteristics**





#### DMP Group : Ushr Acquisition (2019 Apr)

 Ushr became DMP Group Company in 2019 Apr
 Promote HD-Map for Social Infrastructure in Global World by Integrating On-Hand Technology of DMP Group.



DMP: Complete 29,205km of Highway Data in JapanUshr: Complete 322,000km of Highway and major roads Data in NA.Continue measuring ordinary roads.



#### Automated Driving selects DMP/USHR 3D HD-Map

GM "Cadillac" selects Ushr HD Map for the World 1st Hands Free Driving.






Cadillac "Super Cruise" (2017 in North America)

 Nissan Motor "ProPILOT 2.0" selects DMP HD Map(\*) for it's Intelligent Highway Driving.
 (\*) DMP provide Cooperation Area Data for Map





Nissan Motor "ProPILOT 2.0" (Fall 2019 in Japan)

※出典:http://www2.nissan.co.jp/SP/SKYLINE/PROPILOT2/?rstid=20140314rst000001001



#### **3D HD-Map Road Features**

Road Features	Examples
Carriageway Markings	Road Studs Road Studs
Multiple Carriageway Markings	
Shoulder Edge	Curb Protection Guardrail Road Fence Rigid Barriers Side Delineator Cushion Barricade Blocks
Road Marking	Fill of Channelizing Strip
Traffic Regulation	登坂車線へ     本線 SLOWER TRAFFIC     本線 THRU TRAFFIC     修 横浜町田 Yokohama Machida     ETC 一般     UUIIIIIIIIIIIIIIIIIIIIIIIIIIIIIIIIIII
Vehicle Traffic Light	
	ata provide with <i>"Vector</i> d by above road features.



#### **Today's Status : 3D HD-Map Maintenance Concerns**

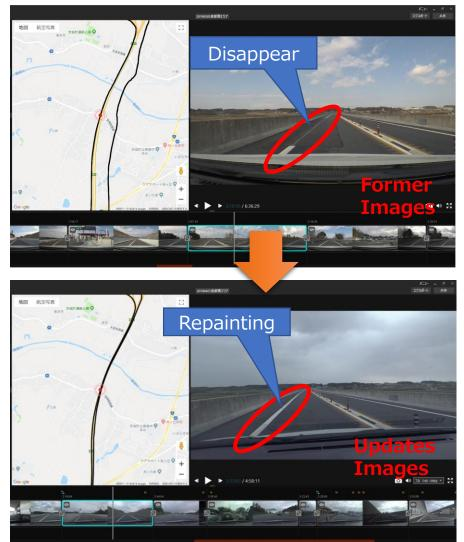
Manual checks are required to capture the non-stractured road changes, so maintaining the "Freshness" and "Maintenance Cost" are major issues .

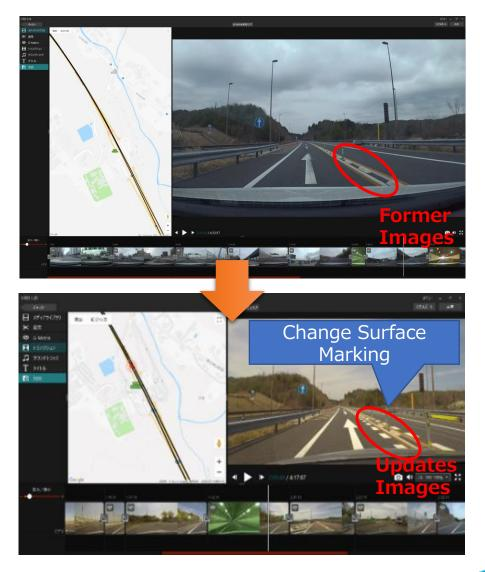
		Today's Status					
Geographical Feature Changes		From Whom	How	When			
Road Structure Changes	New Road Development Road Extension Changes to lane shape Changes to number of lanes Widened roadways Add/remove/change ICs Add/remove/change SA/Pas Add/remove/change JCT Add/remove/change toll gates Changes in merging lanes	<ul> <li>✓ Road Operators' Information</li> </ul>	<ul> <li>✓ Monitoring the Website of Road Operators'</li> <li>✓ Direct Interview</li> </ul>	<ul> <li>✓ 1month ahead of Changes</li> </ul>	<page-header><text><text><text></text></text></text></page-header>		
Beside Road Structure Changes	Changes to number of lanes Widened roadways Changes in merging lanes	✓ Ditto	✓ Ditto	✓ 2 to 4 weeks ahead of changes	<ul> <li>Incomplete coverage of information</li> </ul>		
	Add/remove/change roadside structure Add/remove/change channelizing strips Add type/color of carriageway markings Add/remove/change emergency stopping areas Repainting of carriageway marking Add/remove/change road signs Add/remove/change road marking Add/remove/change traffic lights		✓ None	✓ None	<ul> <li>✓ Difficult to detect Road changes</li> </ul>		



Drive the area to collect images and detect the changes by comparing with former images

□ Carriageway Marking / Road Sign / Repainting Arrow



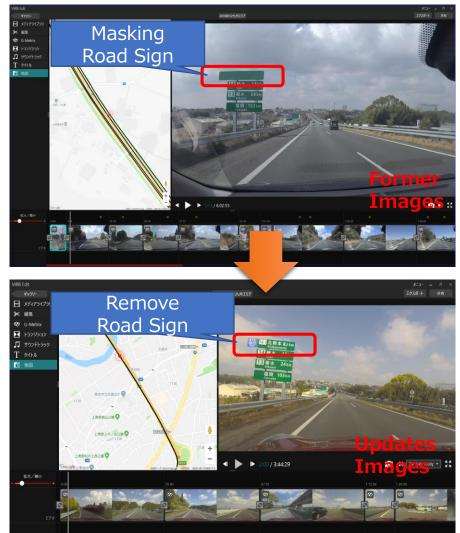




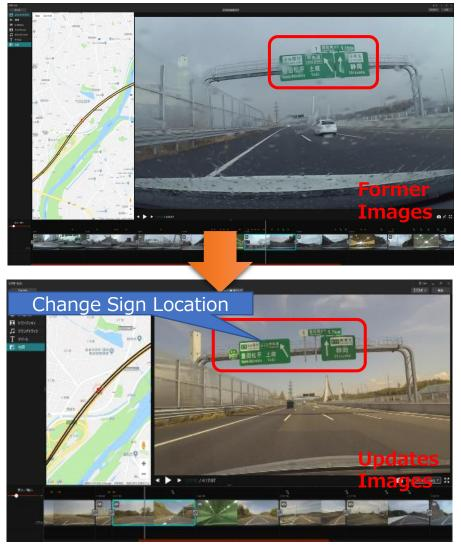
#### **Data Extracting of Today**

Drive the area to collect images and detect the changes by comparing with former images

□ Remove the Road Sign



□ Move the Road Sign

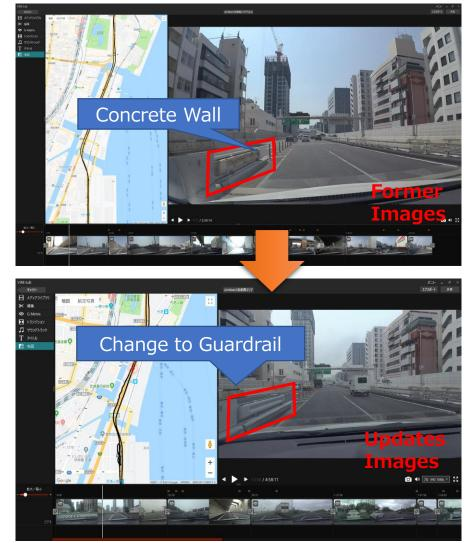




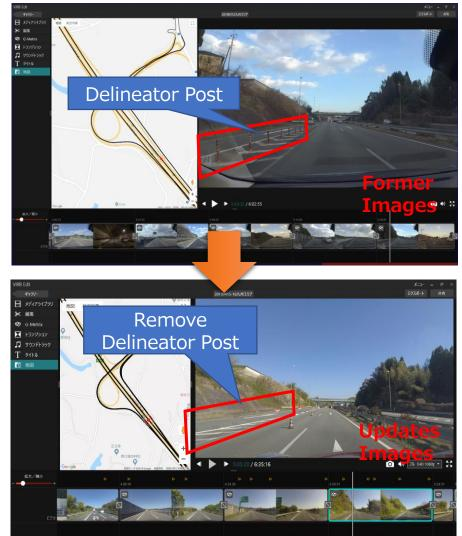
#### **Data Extracting of Today**

Drive the area to collect images and detect the changes by comparing with former images

□ Change Shoulder Edge (Guardrails)



□ Add/Remove Shoulder Edge (Delineator Posts)

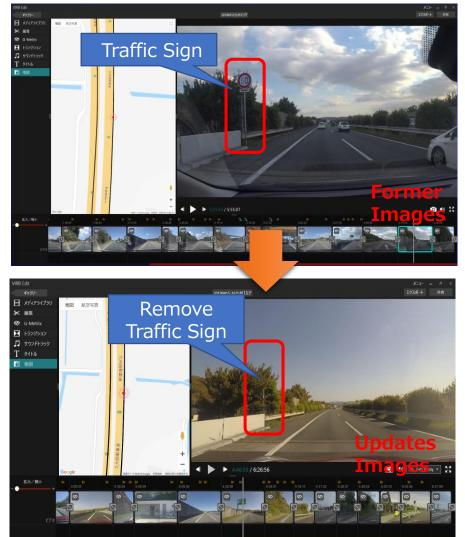




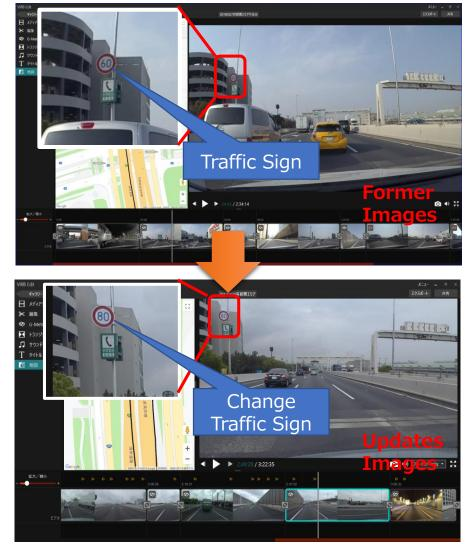
#### **Data Extracting of Today**

Drive the area to collect images and detect the changes by comparing with former images

□ Remove Traffic Sign



□ Change Traffic Sign





#### **Solution for 3D HD-Map Maintenance**

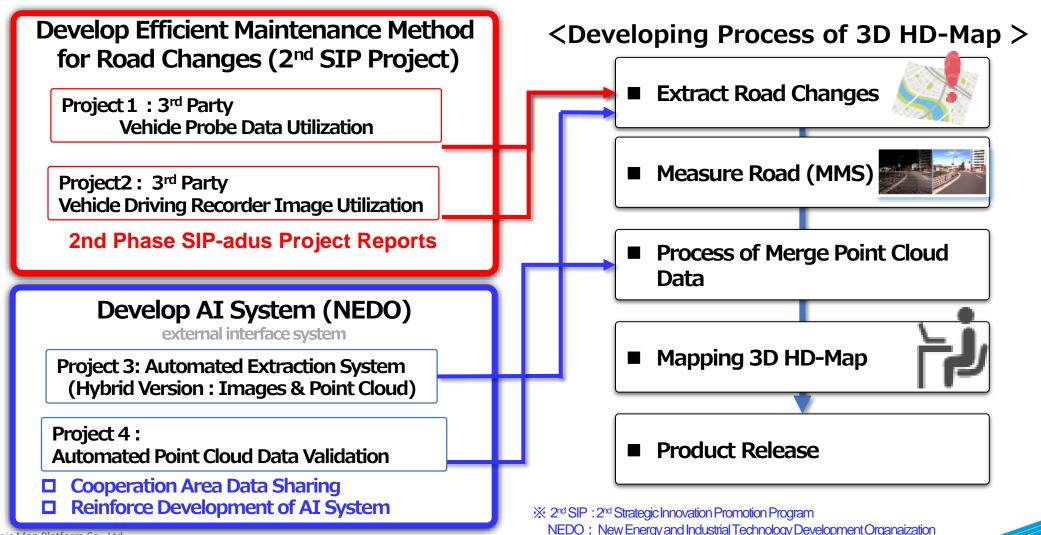
Manual checks are required to capture the non-stracutured road changes, so maintaining the "Freshness" and "Cost Effectiveness" are major issues .

Geographical Feature Changes		Today's Status					
		From Whom	How	When			
Road Structure Changes	New Road Development Road Extension Changes to lane shape Changes to number of lanes Widened roadways Add/remove/change ICs Add/remove/change SA/PAs Add/remove/change JCT Add/remove/change toll gates Changes in merging lanes	<ul> <li>✓ Road</li> <li>Operators'</li> <li>Information</li> </ul>	<ul> <li>✓ Monitoring the Website</li> <li>✓ Direct hearing</li> </ul>	1 month ahead of Changes	<complex-block></complex-block>		Develop Automated System for Road Change Detection
Besid	Changes to number of lanes Widened roadways Changes in merging lanes Add/remove/change roadside			2 to 4 weeks ahead of Changes	•Comprehensiveness is low		✓ Probing Vehicles
Beside Road Structure Changes	structure Add/remove/change channelization strips Add to type/color of	<ul> <li>✓ No systematic way of information gathering.</li> <li>✓ Difficult to detect the changes on time.</li> </ul>					✓ Image Recognition
	Add/remove/change emergency stopping areas Repainting of carriageway						etc.
Changes	marking Add/remove/change road signs Add/remove/change road markings Add/remove/change traffic lights			understand th tructural char			

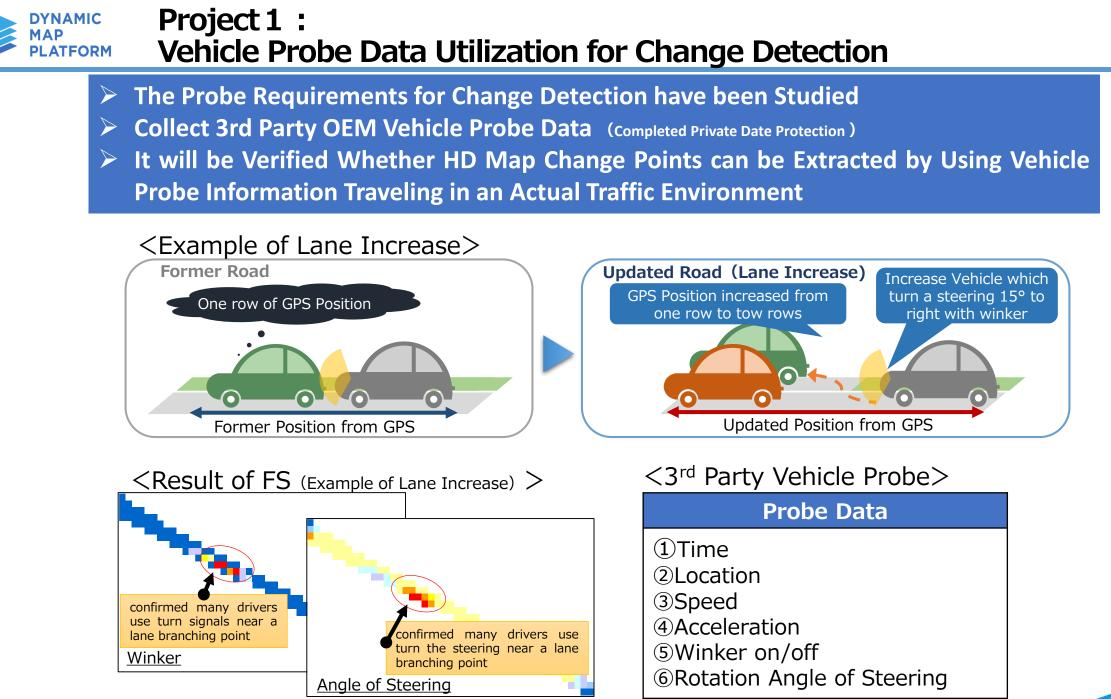


#### **Challenges for 3D HD-Map Maintenance Solution**

Examine Effective Road Change Detection through Grant-in-AID for Scientific Research Programs: 2<sup>nd</sup> SIP/NEDO(\*)

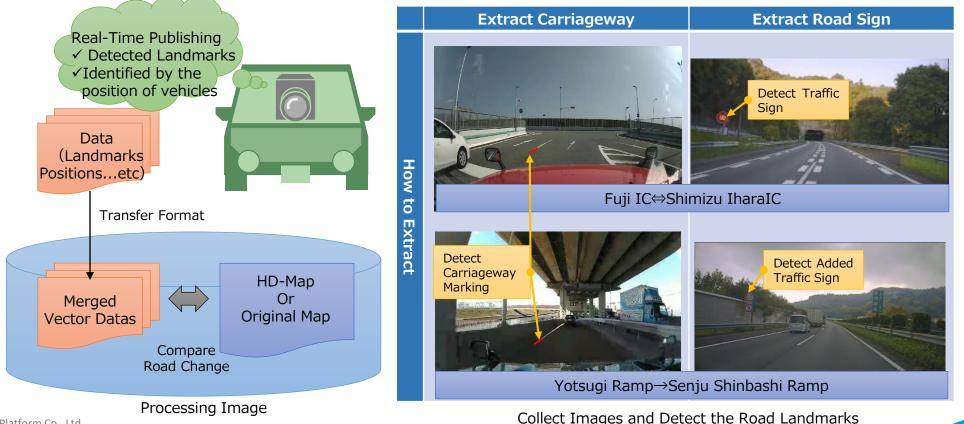


14



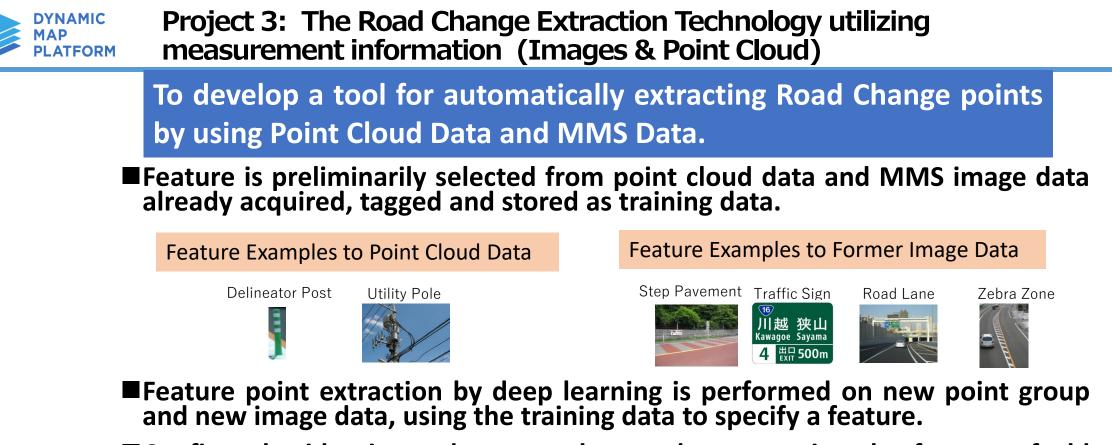
#### **Project2**: DYNAMIC Vehicle Driving Recorder Image Utilization for Change Detection PLATFORM

- Visual Landmarks such as Road Signs and Road Markings can be Detected from Images **Generated by Drive Recorders.**
- The Positions of Visual Landmarks can be Identified by the Position of Vehicles.  $\geq$
- **Generate Vector Data from Landmarks and Positions**
- **Compare The Vector Data with HD Map(Vector data)to Confirm Landmark Changes** >

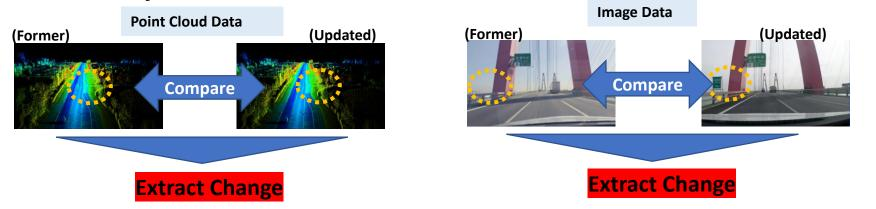


©2019 Dynamic Map Platform Co., Ltd.

MAP



Confirm the identity and extract changes by comparing the feature of old data and newly extracted feature of the area of interest.

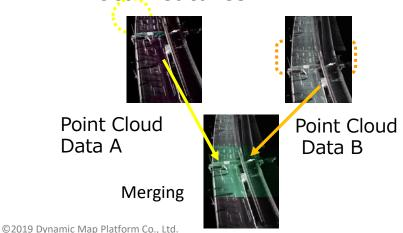




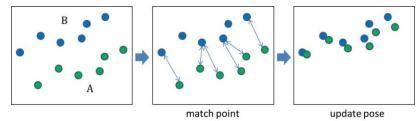
#### Project 4 : Automated Point Cloud Merging Technology

To develop a tool for mechanically performing Point Cloud Data joining processing using annotated Point Cloud Data.

- Method 1 : Deep Learning
- 1) Feature is previously extracted from already acquired point cloud data, and tag data is added to accumulate as training data.
- 2) Feature is extracted by deep learning using the training data from new point cloud data B.
- 3) The Point Clouds are matched with each other by using the two extracted local features.



- Method 2 : Algorithm (ICP%)
- 1) The nearest point in the Point Cloud Data B is searched from each point of the Point Cloud A by using the annotated (Label) data (geographic feature).
- 2) Adjust the each Point Cloud Data to minimize the difference between and join the Point Clouds.



> Automated Smooth Validation System, by Joining/Connecting Point Cloud Data

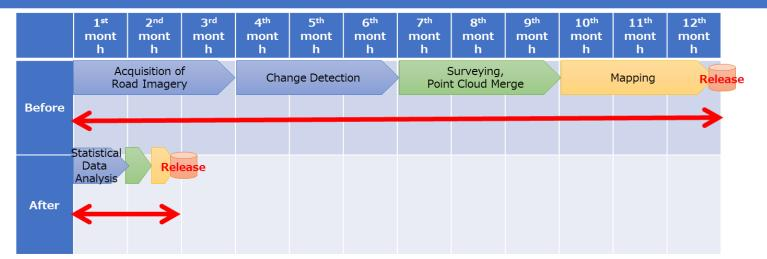
Utilize above Method based on the conditon/efficiency use of Point Cloud Data

※IPC Method : Iterative Closest Point Method Algorithm for merging calculation, by minimizing the distance between 2 cloud data



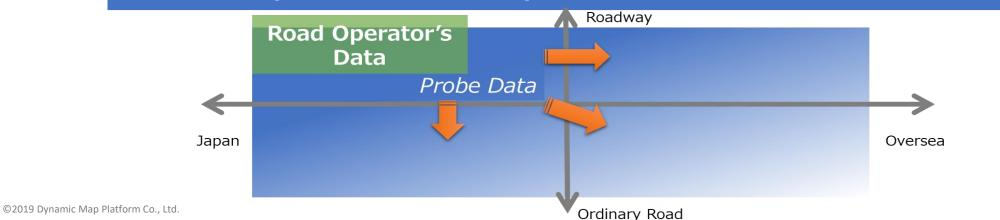
#### **Goal of our Challenges for 3D HD-Map Solution**

#### ➢ Maintain "Freshness" of 3D HD-Map : Drastic Reduce of Lead Time : 12months → 2months



> Achieve DMP Goal through "Ushr Acuition" and "Automated Solution"


- Futher expansion to "Global Market"
- Widespeard into "Ordinary Road"





**Closing Remarks** 

## "Remodeling of the earth"



# **DMP Group** deliver "Safety" and "Comfort" to the WORLD of Automated Driving !