



# **OADF** – An Introduction

Prokop Jehlicka | Member of the Open AutoDrive Forum and Chairman of SENSORIS November 2018, Tokyo, Japan

## Maps and Sensors are Essential

### (H)AD requires

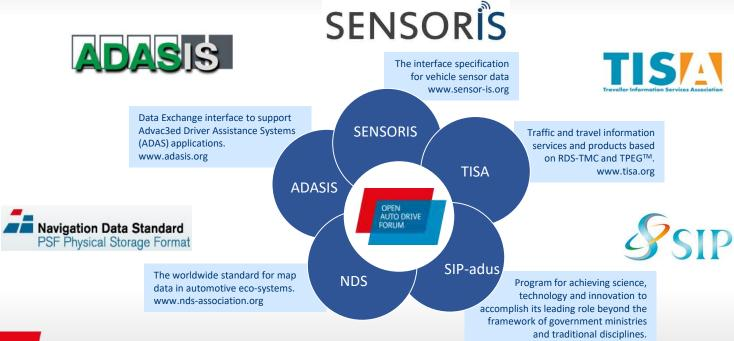
- The support of high-definition maps
- With a very high update frequency
- From different sources

#### **Exchange of sensor, map and external data mandates**

- Harmonization of international standards
- Alignment of data models along the data flow
- Global cooperation between stakeholders



# The Initiative – closing the loop





## OADF - Setup

### **Steering Committee**

Chairmen of the participating organizations

ADASIS Michael Klingsöhr (Bosch)

NDS Martin Schleicher (Elektrobit)

SENSORIS Prokop Jehlicka (HERE Technologies)

TISA Matthias Unbehaun (TISA)

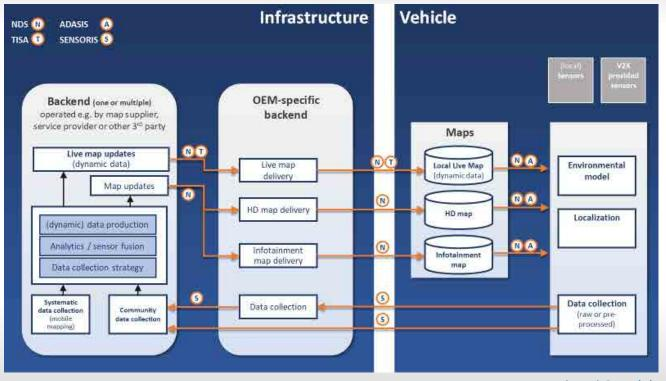
### **OADF Speaker**

Matthias Unbehaun, TISA Executive Director

until May 2018: Dr. Volker Sasse, NDS Chairman



## **OADF - Ecosystem**





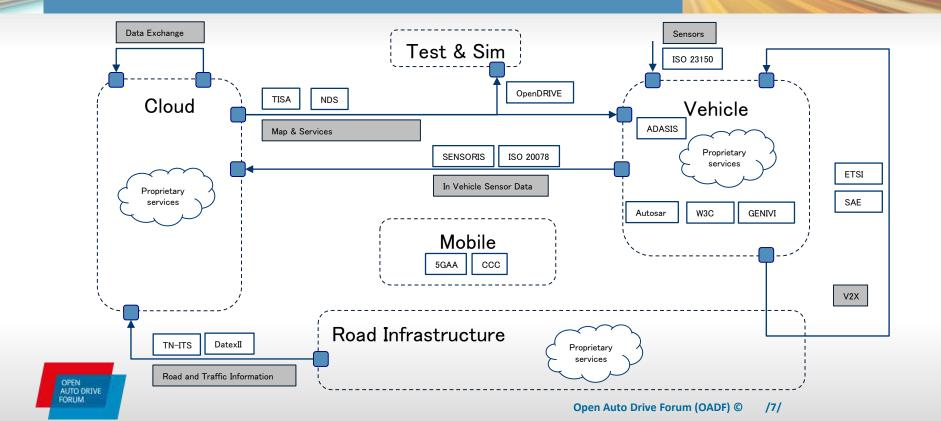
### **Achievements and activities**

#### **Task Forces**

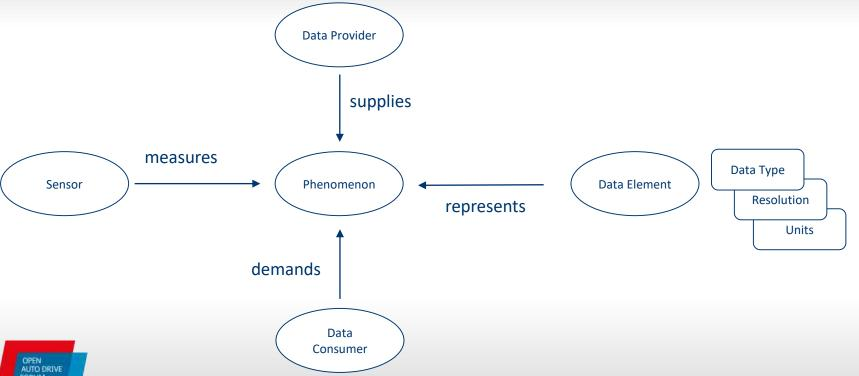
- Lane Numbering (NDS, TISA)
- Reliable Maps (NDS, ADASIS)
- Location Cross Referencing (NDS, TISA)
- Open Catalogue Registry (SENSORIS, NDS)



### **OADF** within automotive

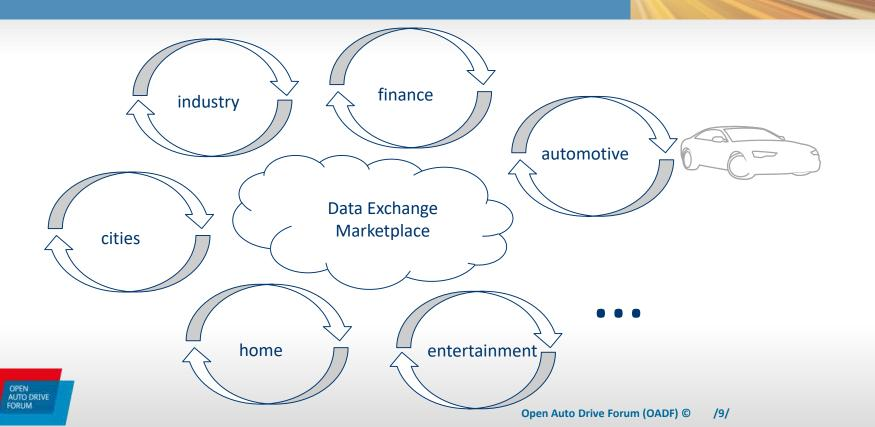


## **Harmonization of Standards**





# **Beyond automotive**



## OADF Contact

#### c/o Navigation Data Standard (NDS) e.V.

Irion & Junker Projektmanagement GmbH Am Rechental 17, D-66903 Gries, Germany

Matthias Unbehaun, OADF Speaker, <m.unbehaun@tisa.org>
Markus Junker, OADF Project Office, <markus.junker@irion-management.com>

http://openautodrive.org/

