## Dynamic map session

Ahmed Nasr Head of Industry & Government Relations, EU

SIP-adus workshop | November 15, 2016

### **HERE in numbers**





## **Millions** of

changes made to the map every day

Today, HERE provides services to nearly all global OEM brands as well as many market leading brands such Microsoft, Amazon, Facebook etc.





In-car navigation systems in Europe and N America use HERE maps



#### Your world in numbers

300%

Increase CO2 emission from traffic congestion 2011-2021

Deaths every day **3.5**K

of all data today is ever analyzed <0.5%



# of smart connected devices in the world, all developed to collect, analyze and share data by 2020



## The power of location

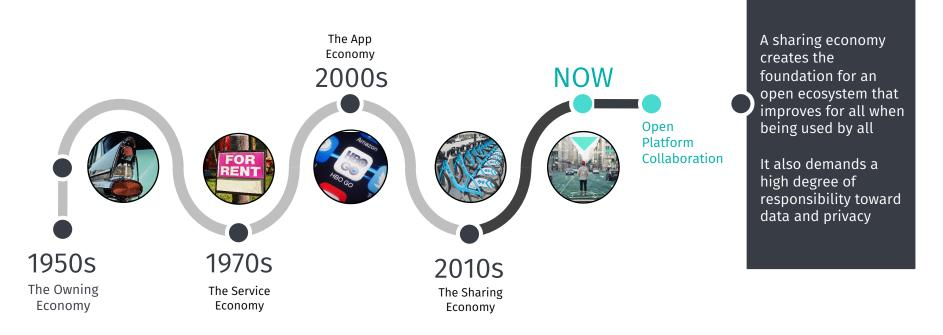




3 SIP-adus Workshop | November, 2016

© 2016 HERE | Confidential

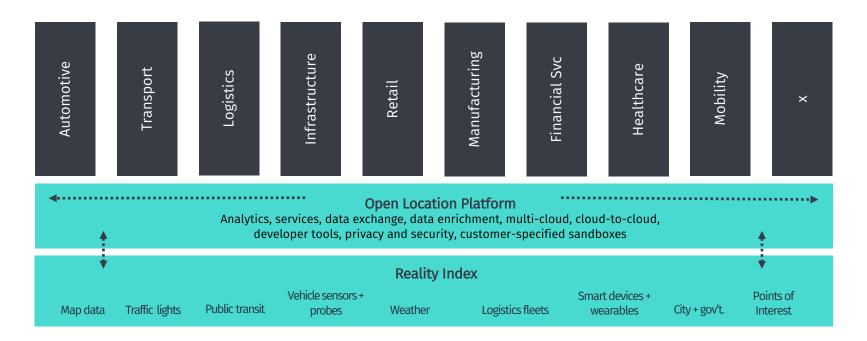
## From Owning to Opening





4 SIP-adus Workshop | November, 2016

## Open Location Platform as the go-to destination for location services







## Real-time data services for the vehicles of tomorrow HD Live Map

Accident right lane

#### Highly Accurate:

Provides the precise localization of vehicles both lateral and longitudinal—to sub-lane level accuracy

#### **Increase Safety:**

• Enables proactive strategy planning for vehicles

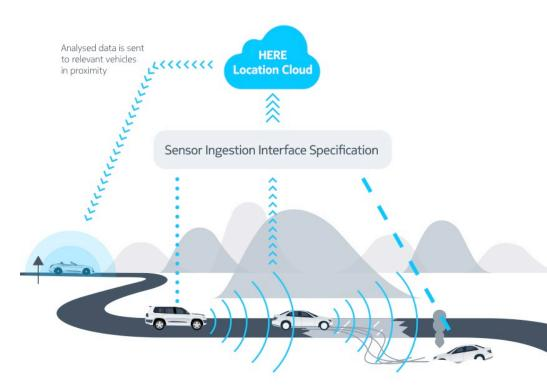
#### Trust inspiring:

Localization model

 Increases your trust and peace of mind by helping to take the "machine-feel" out of vehicle automation

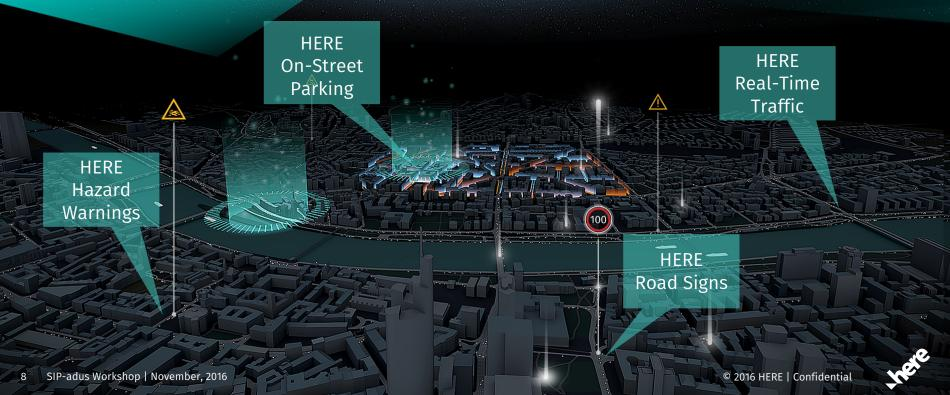
# The Sensor Data Ingestion Interface (SDII) SENSORIS

- The Sensor Data Ingestion Interface Specification describes the needed technical requirements of data sets for vehicles submitting rich data gathered by on-board car sensors.
- With a common interface specification, the data generated would be analogous regardless of vehicle manufacturer and could thus be pooled, processed and analyzed to create a detailed live view of road and traffic conditions.

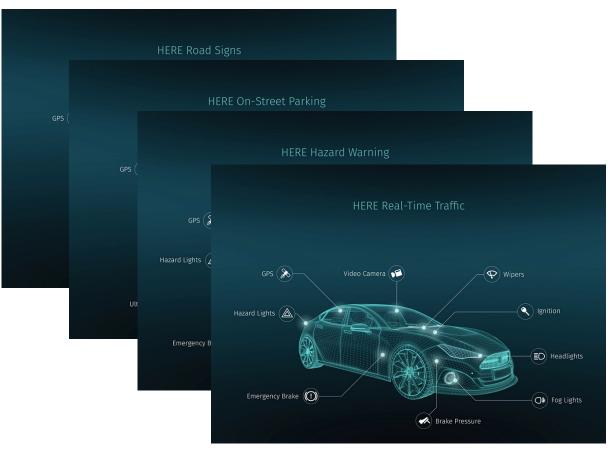


### A new generation of data services





## Car sensor data is turning into new type services





SIP-adus Workshop | November, 2016

9

## Our winning formula



• **Real-time location-aware data** that serves more use cases than what conventional digital maps do today

- An **open ecosystem** that improves for all with use without sacrificing privacy
- Automation of processes for detecting change in the world, making sense of it, and telling users exactly what they need for better decisions



© 2016 HERE | Confidentia

