SIP-adus – Automated Driving Systems FOT with Dynamic Map

15th Open Auto Drive Forum Event

Online, May 6, 2021

Satoru NAKAJO, the University of Tokyo, a member of SIP-adus





Contents of this presentation

1. Overview of SIP-adus and the FOT

2. Status of FOT 2020 and plan of 2021

3. Related activities

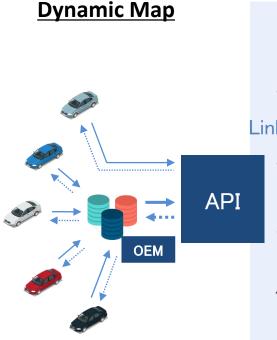


1. Overview of SIP-adus

أوالم أأواهم كأوالا أوالي الأوالي الأوالي الأوالي الأوالي الأوالي الأوالي الأوالي الأوالي الأوالي



Overview of Dynamic Map



API : Application Program Interface



Dynamic Data

Movement of Vehicles, Status of Pedestrians, Traffic Signals etc.

Semi-dynamic Data

Accidents, Traffic Jams, Detailed Weather etc.

Semi-static Data

Combine various data

Traffic Regulation, Road Construction, Weather etc.

Static Data

=High Definition 3D Map

Road, Lane, 3D Shape of Structures etc.

Digital Mapping

Various Uses

Platform

3D Common Platform Data

Point Clouds, Graphics, Probe Data etc.



SIP 2nd phase FOT (2018-, original plan)

Test Participants:

For a wide variety of people including overseas OEM, parts and system suppliers, universities, research organizations and venture companies.

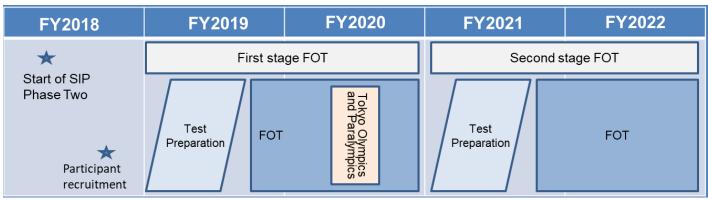
Period:

- 1st stage field operational test (2019 to2020)
 - Field tests of necessary cooperative infrastructure technologies to achieve level 4 autonomous driving on freeways and ordinary roads.

2nd stage field operational test (2021 to 2022)

- Modifications to the cooperative infrastructure technologies that came to light in the 1st stage FOT
- Field operational testing for new R&D issues in preparation to establish a test environment for the legacy cooperative infrastructure system

Schedule



^{*}There is the possibility the FOT will not take place during the Tokyo Olympics and Paralympics.



Participants for the FOT (-2020)

AISAN TECHNOLOGY CO.,LTD.

Valeo Co., Ltd.

SB Drive Corp.

Epitomical Limited

Kanazawa University

Continental Automotive Corporation

Saitama Institute of Technology

JTECT CORPORATION

SUZUKI MOTOR CORPORATION

SUBARU CORPORATION

Sompo Japan Nipponkoa Insurance Inc.

DAIHATSU MOTOR CO., LTD.

Chubu University

Tier IV, Inc

TOYOTA MOTOR CORPORATION

Nagova University

NISSAN MOTOR CO.,LTD.

BMW Group

Hino Motors, Ltd.

Field auto Inc.

Volkswagen Group

Bosch Corporation

Honda Motor Co., Ltd.

Mazda Motor Corporation

Mitsubishi Electric Corporation

MITSUBISHI MOTORS CORPORATION

Meijo University

Mercedes-Benz Co., Ltd.

Advanced Smart Mobility Co., Ltd.

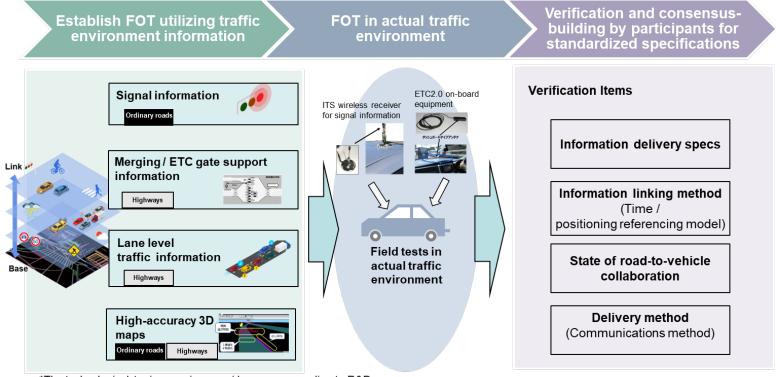
29 participants (20 Feb. 2020)



SIP Tokyo Waterfront City Area FOT

Objective:

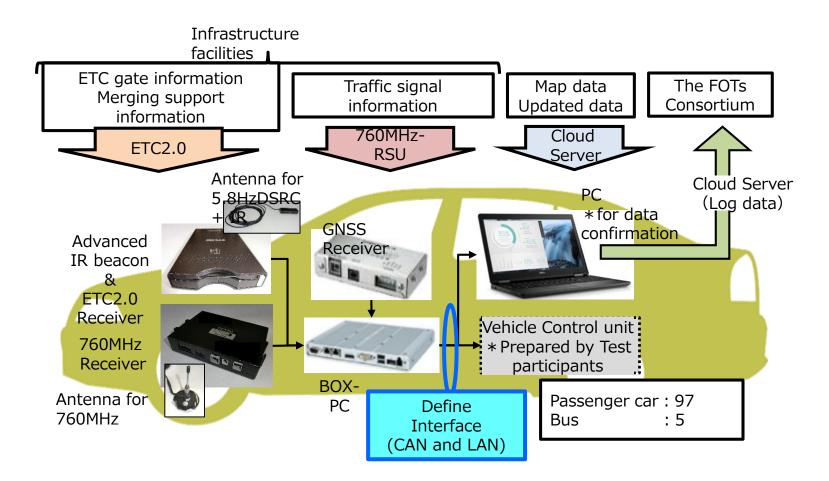
The purpose of the FOT and consensus-building is to create standardized specifications for how information is delivered, how to link information and information delivery specifications by establishing a test environment utilizing traffic environment information.



^{*}The technological topics may increase/decrease according to R&D progress



SSIP Test equipments for the FOT



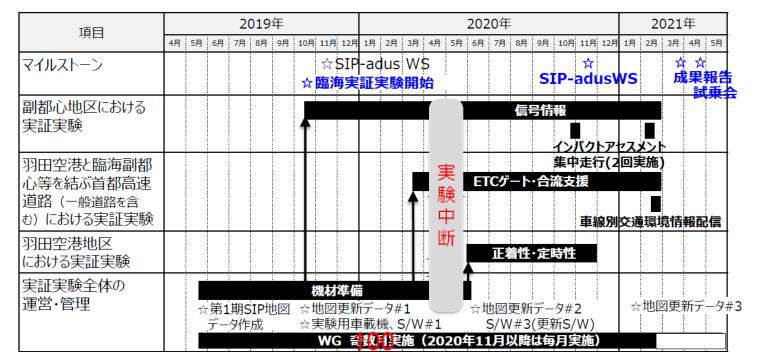


2. Status of FOT 2020 and plan of 2021

ا و الله إلا و الله و الله الله و الله و

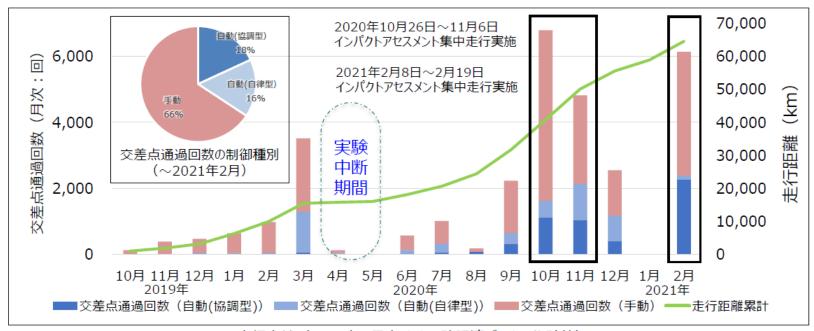


- The FOT had started on 2019 for the preparation.
- Suspended 2 montFOT 2020 had started on 2019 for preparinghs in 2020 because of COVID-19 and extended the plan.
- FOT had completed in Feb. 2021. The report is preparing now for the publication.





- ✓ Total traveled distance was over 64,000km in 16 months in waterfront area.
 - detected by vehicle behavior management devices, original plan was 54,000km.



走行実績(2021年2月末時点で確認済データの集計値)



<Waterfront area>

- √ 16 teams (21 participants) ran.
- ✓ Approx. 30,000 times cross the intersections (automated driving 1/3).
 - > Enough data was collected to evaluate the effectiveness of infra. data.

<Metropolitan expressway>

- √ 8 teams (8 participants) ran.
- ✓ Approx. 250 times cross the merging section (automated driving 17 times).
 - The data may not enough to evaluate.

<Haneda airport area>

- √ 3 teams (4 participants) ran.
- ✓ Approx. 300 laps and over 400 correct arrival control tests.
 - Enough data was collected to evaluate the effectiveness of infra. data.



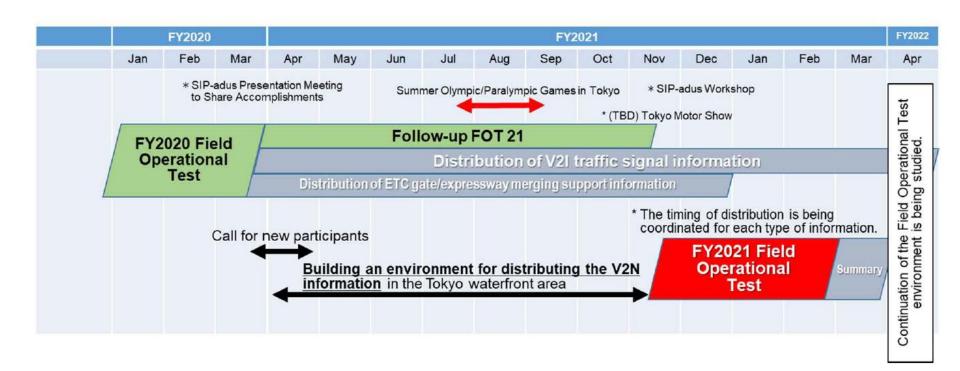
✓ The report (in English) will be released soon on SIP-adus website.

https://en.sip-adus.go.jp/rd/

SIP Plan of 2021

✓ Call for FOT 2021 is opened (till 6 May. (today..))

https://www.nedo.go.jp/english/news/ZZCD 100015.html

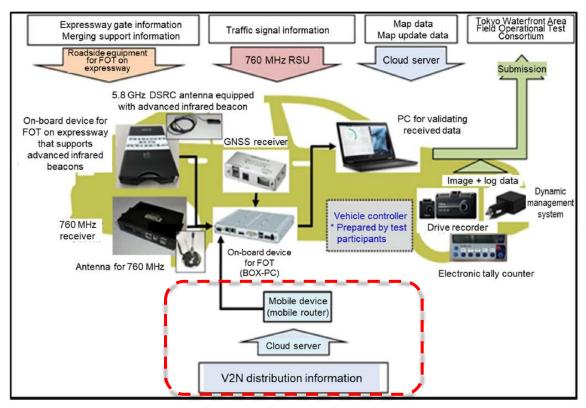




SIP Plan of 2021

- ✓ Plan to distribute traffic signal info. through V2N.
- Possibility to use ADASIS standard will be discussed.







Q1. Which derivable would you like to expect most for the result of SIP-adus FOT?


- 1) Detailed report (in English)
- 2) Deployment in Japan (to start real service)
- 3) Standards
- 4) No special expectation



3. Related activities



SSIP Dynamic Map Platform Co., Ltd.



Route information included



- ✓ A private company to provide the basic HD map.
- ✓ Start providing map data for expressways and highways from Mar. 2019. (total 31,777km)
- ✓ Automated vehicle with DMP data have been released from 2019.



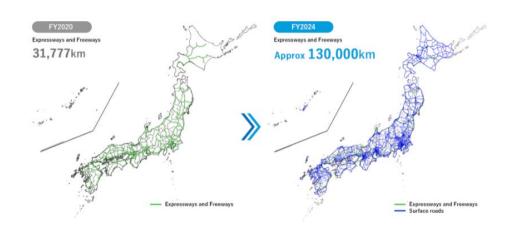


https://www.dynamic-maps.co.jp/en/index.html



SSIP Dynamic Map Platform Co., Ltd.

- Introducing Next-Generation High-Precision 3D Map Data with Coverage Expansion from Expressways to Surface Roads. (news release on 7 Apr. 2021)
 - > FY2023: Approx. 80,000 km
 - > FY2024: Approx. 130,000 km





Next-Generation HD maps feature example *5



SIP Future Plan and further international collaborations

- The activities of SIP-adus are Open basis.
 - Focus on FOTs with real data.
 - Open the results of the project (in English).
- ✓ SIP-adus workshop 2021 is planed.
 - ✓ 9 Nov. to 11 Nov. 2021
 - ✓ Info. will be released on SIP-adus website

https://en.sip-adus.go.jp/

✓ Keep in touch!

