

# From SIP-adus workshop 2020

Tokyo (Online), November 11, 2020

Satoru NAKAJO, the University of Tokyo







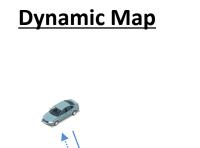
1. Dynamic Map

2. FOT 2020

3. International collaborations



## Overview of Dynamic Map







OEM



#### Dynamic Data

Movement of Vehicles, Status of Pedestrians, Traffic Signals etc.

#### Semi-dynamic Data

Accidents, Traffic Jams, Detailed Weather etc.

#### Semi-static Data

Combine various data

Traffic Regulation, Road Construction, Weather etc.

#### **Static Data**

=High Definition 3D Map

Road, Lane, 3D Shape of Structures etc.

**Digital Mapping** 

Uses

Various

#### Platform

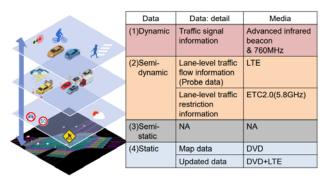
### 3D Common Platform Data

Point Clouds, Graphics, Probe Data etc.

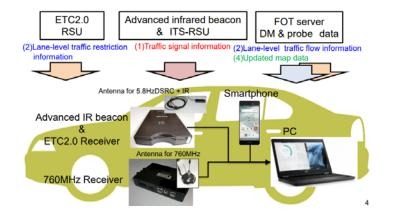


# SIP Dynamic Map FOT 1st Phase (-2018)


#### **Data for Dynamic Map FOT**



#### System for Dynamic Map FOT



#### **FOT situations**



Change road shape (3 lanes >>4lanes) = Updated Map



Semi-dynamic: Lane-level traffic restriction information



Semi-dynamic: Lane-level traffic flow information



Dynamic: Traffic signal information, vehicle location

### **Result of Dynamic Map FOT**

✓ The results were opened on SIP-adus website.



# SIP Dynamic Map FOT 1st Phase (-2018)

#### **Participants: 22 participants**







































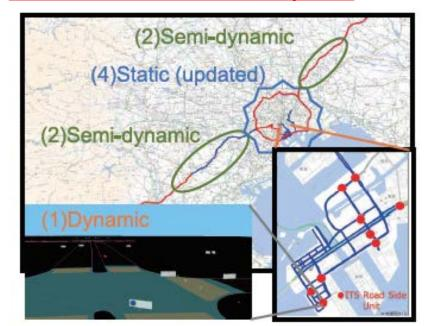






\* Participants of the FOT for Dynamic Map or HMI

#### Test area: over 758km of Map data





### After the results of 1st phase



CASE STUDIES

#### **SERVICE**

Provided Service / Current Development Status

As at the end of March 2019, we have completed the initial preparation of data for 29,205 km of expressways and highways across Japan and provide the data for a fee.

> To deal with newly extended or altered roads, we have started preparing updated data. For ordinary roads, we assume that data preparation starts from densely populated areas.

#### Expressways and Highways Across Japan

We have completed the initial preparation of data for 29,205 km (link length) of expressways and highways across the country, and have begun providing this data for a fee since the end of March 2019. This data is now being used for highly accurate navigation, ADAS and automated driving applications by OEMs in and outside Japan. (The data is provided via map data providers.) We have also started preparing data for expressways and highways opened after our initial data preparation set, and this data will enter the market at the end of September 2019 (for expressways opened before the end of March 2019). We will also progressively update data for newly extended or repaired roads.



Total: 29,205 km

✓ Created a company (DMP) to produce base map.

أرأ وسركا فالأرأأ وسركا بالأراث

- ✓ Start providing map data for expressways and highways from Mar. 2019. (total 29,205km)
- ✓ Automated vehicle with DMP data have been released from 2019.

https://www.dynamic-maps.co.jp/en/index.html



# SIP 2nd phase FOT (2018-, original plan)

### **Test Participants:**

For a wide variety of people including overseas OEM, parts and system suppliers, universities, research organizations and venture companies.

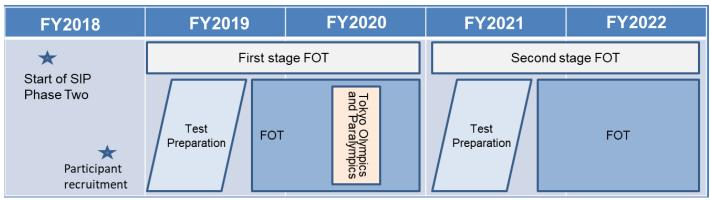
#### Period:

- 1<sup>st</sup> stage field operational test (2019 to2020)
  - Field tests of necessary cooperative infrastructure technologies to achieve level 4 autonomous driving on freeways and ordinary roads.

#### 2<sup>nd</sup> stage field operational test (2021 to 2022)

- Modifications to the cooperative infrastructure technologies that came to light in the 1st stage FOT
- Field operational testing for new R&D issues in preparation to establish a test environment for the legacy cooperative infrastructure system

#### Schedule



<sup>\*</sup>There is the possibility the FOT will not take place during the Tokyo Olympics and Paralympics.



### Participants for the FOT (-2020)

AISAN TECHNOLOGY CO.,LTD.

Valeo Co., Ltd.

SB Drive Corp.

**Epitomical Limited** 

Kanazawa University

Continental Automotive Corporation

Saitama Institute of Technology

JTECT CORPORATION

SUZUKI MOTOR CORPORATION

SUBARU CORPORATION

Sompo Japan Nipponkoa Insurance Inc.

DAIHATSU MOTOR CO., LTD.

Chubu University

Tier IV, Inc

TOYOTA MOTOR CORPORATION

Nagova University

NISSAN MOTOR CO.,LTD.

BMW Group

Hino Motors, Ltd.

Field auto Inc.

Volkswagen Group

**Bosch Corporation** 

Honda Motor Co., Ltd.

Mazda Motor Corporation

Mitsubishi Electric Corporation

Meijo University

Mercedes-Benz Co., Ltd.

Advanced Smart Mobility Co., Ltd.

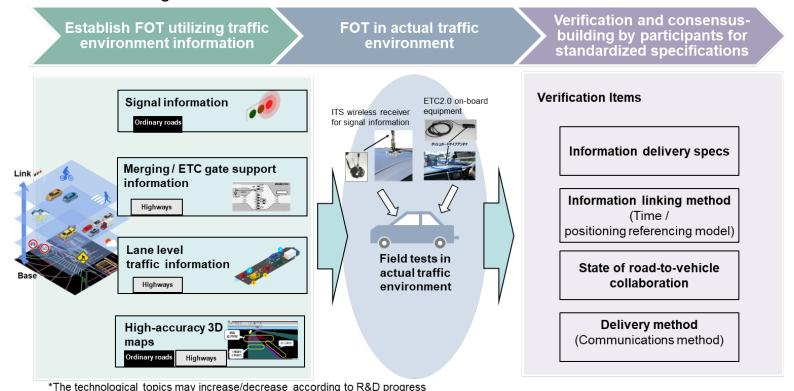
MITSUBISHI MOTORS CORPORATION

29 participants (20 Feb. 2020)

## SIP Tokyo Waterfront City Area FOT

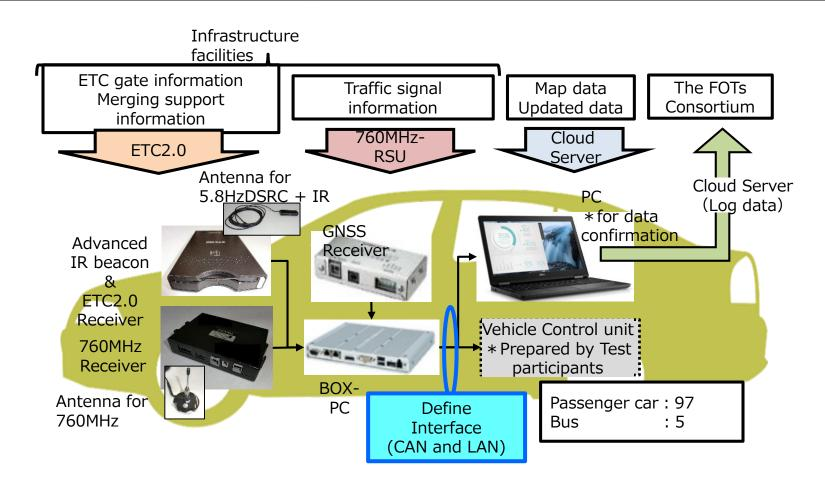
#### **Objective:**

The purpose of the FOT and consensus-building is to create standardized specifications for how information is delivered, how to link information and information delivery specifications by establishing a test environment utilizing traffic environment information.





## SIP Test equipments for the FOT





### FOT re-scheduling

### √ FOT re-scheduling

- > FOT will continue till the end of Feb. 2021 (2 month extension)
- > Test-ride event will be planed in 2021 (postponed from 2020)
- > FOT plan for 2021 will be released by the end of 2020



### International collaborations

#### ✓ ISO

- Deeply contributed the related items on ISO/TC204/WG3
  - ✓ ISO/20524-1 and 2: Geographic Data Files 5.1
  - ✓ ISO/17572-4: Precise Relative Location Referencing
  - ✓ TS/22726-1 and 2: Dynamic Data and Map DB Specification for Connected and Automated Driving System Aps and others,
- ✓ OADF (Open AutoDrive Forum), the industrial standards forum
  - participate as a Steering Committee member



## SSIP Further collaborations Further collaborations

#### OADF/ADASIS

- ✓ SIP-adus is thinking about using some OADF members' standards at the FOT
- ✓ Discussion with ADASIS for the possibility for FOT 2021-2022
- ✓ Sent a letter from NEDO to ADASIS AISBL to ask for providing v3 specification for SIP-adus FOT
  - Got the documents and studying now.

Seeking for other collaborations...



### For the future

### √ The activities of SIP-adus are Open basis

- > Focus on FOTs with real data.
- > Open the results of the project (in English).
- > Keep, enhance international harmonization / collaborations.

### ✓ Keep in touch!