

Society 5.0

Data convergence

high degree of convergence between cyberspace (virtual space) and physical space (real space).

Economic advancement

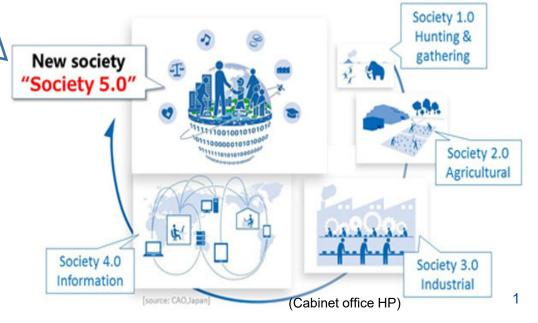
Solution of social problems

provision of products and services that are needed to the people that need them at the time they are needed



human-centered society in which anyone can enjoy a high quality of life full of vigor Strategic Innovation Promotion Program
SIP 2nd FY2018~FY2022

12 themes on going (SIP-adus is one of them) adus; Automated driving for universal services



Outline of SIP



- √ promote 5-year R&D (FY2018 FY2022)
- ✓ from fundamental research to social implementation and commercialization

> Promote cross-sector collaboration

- ✓ enhancing cross-ministerial cooperation
- ✓ promote industry-academia-government collaboration

> Leadership and total Budget

✓ CSTI appointed Program Directors and allocates the budget for each research theme.*



Cross-ministerial Strategic Innovation Promotion Program

Council for Science, Technology, and Innovation

Governing Board (CSTI Executive Members)

Executive Director of SIP (Assigned from 2018)

Program Director (PD)

(assigned to Cabinet Office for each policy issue)

Steering Committee

PD (Chairman), relevant ministries, experts, management agency, Cabinet Office (secretariat)

Related governmental research institutes, Universities, private companies, etc.



^{* ¥28}bil in total per year for SIP 12 themes

2nd phase of SIP (FY2018-2022) - 12 Programs



01 Cyber Space Base Technology

Cyber Space technology utilizing big data and AI technologies

02 Physical Space Base Technology



Physical space digital data Processing technologies

03 Security

Cyber and physical security for creation of safe IoT society





12 Ocean



11 Land and maritime logistics Smart logistics services



exploration technologies

10 Health and medical care

Advanced diagnosis and medical care system by AI hospital





Strengthening of national resilience (disaster prevention and management)





08 Energy and environment Energy system for decarbonizing society





Practical implementation of

the automated driving

systems and services

Material revolution utilizing integrated material development system

05 Material Development

06 Quantum base technology

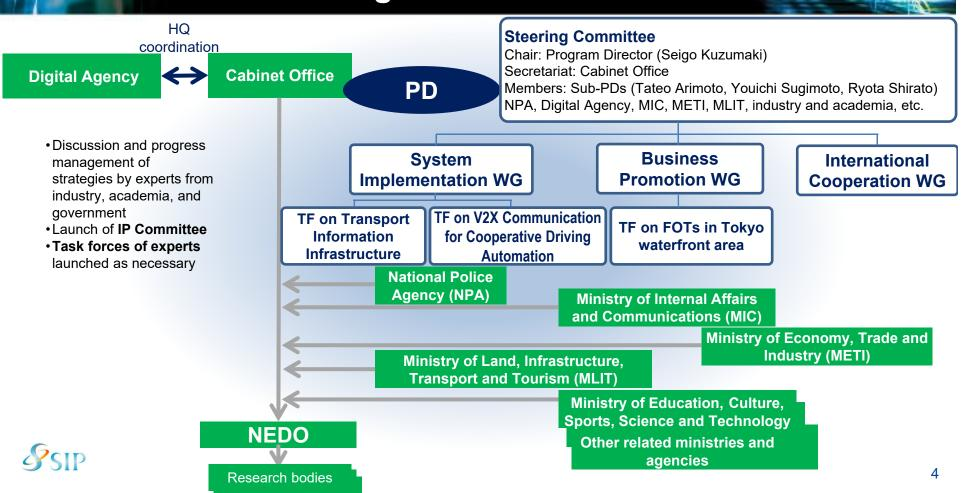
Implementation technology of Society 5.0 utilizing quantum technologies



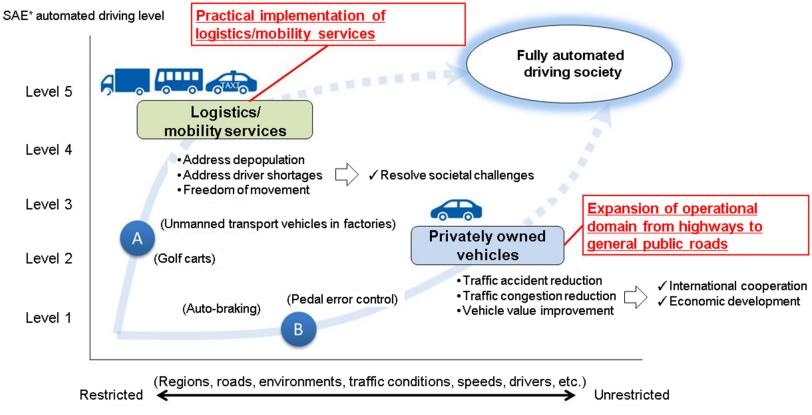




Promoting structure of SIP-adus

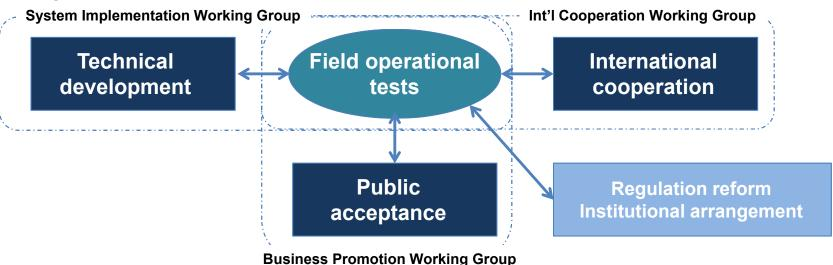


Overview of 2nd Phase of SIP-adus



Focus themes

[4 pillars]



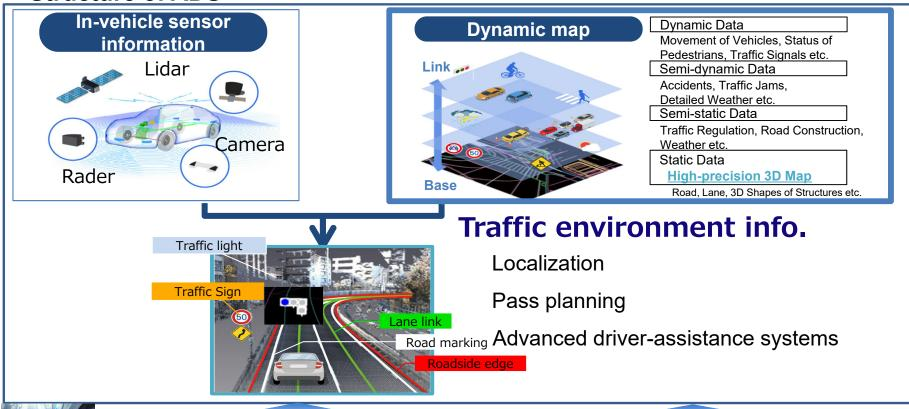
[Focus themes]

- (I) Traffic environment information (Dynamic map)
- (II) Traffic environment data portal
- (III) Virtual validation platform for ADS safety assurance
- (IV) Evaluation methodology of Intrusion detection system



Dynamic map

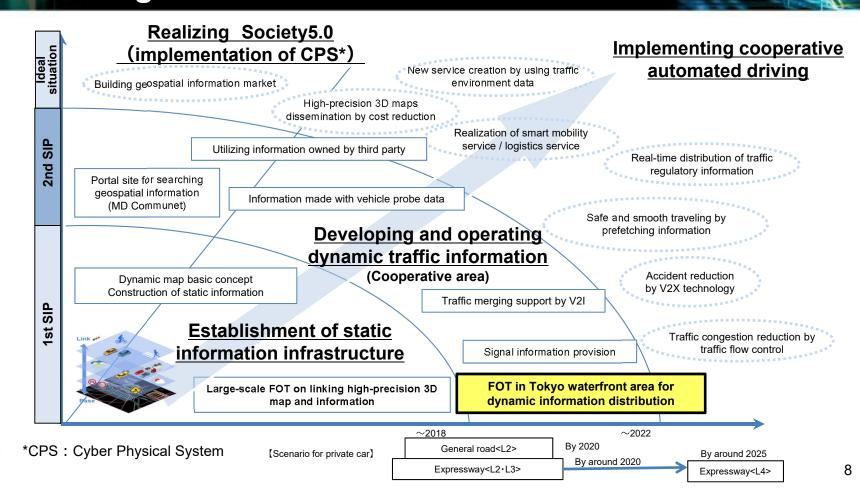
Structure of ADS



Technology development in cooperative areas



Building the Traffic Environment Info. Framework



FOTs in Tokyo waterfront area

- Promoting standardization in an internationally open experimental environment under public roads and mixed traffic
- Promoting R&D by drawing out private investment through a matching fund format with industry-academia-government collaboration





(a)Tokyo Waterfront City area

- > Signal display and change timing information via ITS infrastructure
- High-precision 3D map linked with signal info. etc.



(b)Haneda Airport area

- > Signal display and change timing information via ITS infrastructure
- Magnetic marker
- Bus stop, designated lane for bus service



(c)Metropolitan Expressway

- Merging assistance at main lanes of expressway
- > ETC gate open/close info.
- Lane level traffic flow regulation info. etc.
- From this Fall, FOT will be expanded to provide dynamic traffic information from a wide area of infrastructure via V2N with the aim of further expanding the operational design domain (ODD) of ADV and mobility / logistics services.

9

Participants of FOT in Tokyo waterfront area

➤ 22 institutions including domestic and foreign automobile manufacturers, auto parts suppliers, universities, start-ups and others













































XAs of July 2021



Safety Assurance

➤ Developing a simulation platform that replaces real vehicle evaluations with sensor modelling that is highly consistent with real phenomena, in order to perform reproducible safety evaluations of automated driving in various traffic environments.

Real experimental test

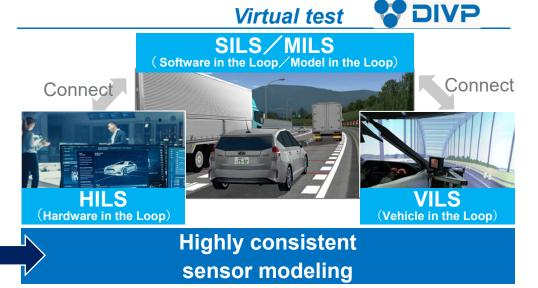














Simulation evaluation of Tokyo waterfront area

- Build Odaiba Virtual-PG environment
 - ✓ Modeling of FOTs in Tokyo waterfront area
 - ✓ Model building of traffic participants
 (3D model) pedestrian/bicycle/vehicle etc.
 - ✓ Reproduction of weather conditions (sunlight, rain, nighttime)



- Evaluation of scenario setting tool including traffic participants
- ✓ Comparative evaluation of sensor detection data and simulation







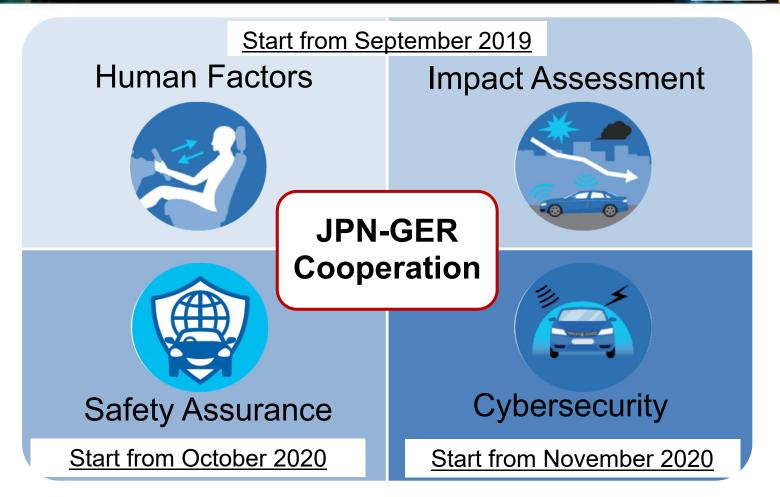




Japan-Germany research cooperation









Japan-EU research cooperation





Human Factors



Safety Assurance



Impact Assessment



Cybersecurity











SIP-adus Workshop 2021




- ✓ Date : November 09-10, 2021
- √ Format : Virtual conference
- ✓ All sessions will be streamed online, additionally streamed in Central European Time and Eastern Standard Time for worldwide participants.

Plenary Session(provisional)

as of September 9

	November 09 (start at9:00)	November 10 (start at 9:00)
AM (JST)	Opening / RegionalActivities	Dynamic Map
	Impact Assessment	Connected Vehicles
PM (JST)	Service and Business Implementation / FOTs + Human Factors (Joint Session)	Safety Assurance
		Cybersecurity
	Japanese Government	Closing
For European Region	start at9:30(CET)/17:30(JST)	start at9:30(CET)/17:30(JST)
For Americas	start at11:00(EST)/*1:00(JST)	start at11:00(EST)/*1:00(JST)



Registration has been opened!

- Plenary Sessions : November 09-10, 2021 (Virtual conference)
- Breakout workshops:

 Schedule to be announced for each theme

For further information, please visit our website https://en.sip-adus.go.jp/evt/workshop2021/