

Smart Mobility, **Empowering Cities**

www.itsworldcongress2019.com **#ITSWC19**





Organised by

Co-hosted by



We Keep Your World Moving

ITS 💐 AMERICA



Activities of SIP-adus and Dynamic Map

SIS09 Challenge of Integrating Automated Vehicles into the Digital Infrastructure

October 22, 2019

Satoru NAKAJO, the University of Tokyo, a member of SIP-adus

Contents of this presentation

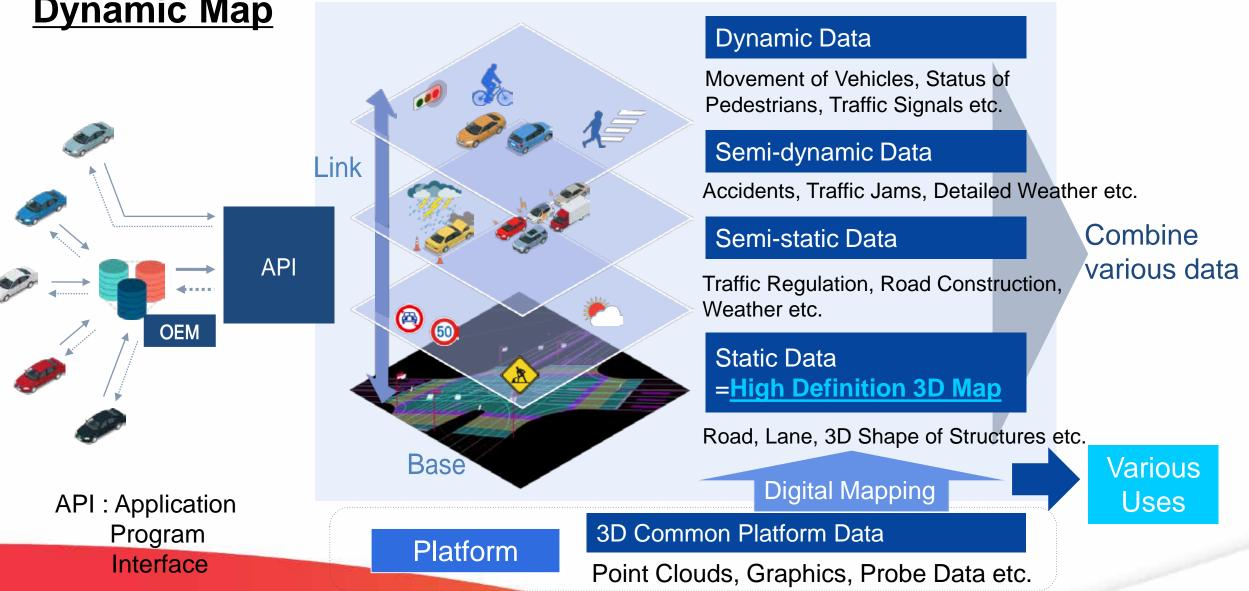
1. Results of the 1st Phase (2014-2018)

2. Ongoing activities within the 2nd Phase (2018-2022)

3. For further international collaboration

1. Results of the 1st Phase (2014-2018)

Overview of Dynamic Map

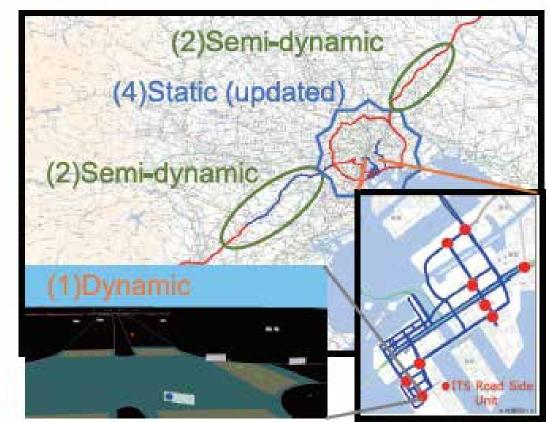


Dynamic Map FOT <u>Participants: 22 participants</u>



* Participants of the FOT for Dynamic Map or HMI

Test area: over 758km of Map data




Dynamic Map FOT

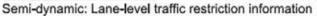
Data for Dynamic Map FOT

	Data	Data: detail	Media
	(1)Dynamic	Traffic signal information	Advanced infrared beacon & 760MHz
	(2)Semi- dynamic	Lane-level traffic flow information (Probe data)	LTE
		Lane-level traffic restriction information	ETC2.0(5.8GHz)
	(3)Semi- static	NA	NA
	(4)Static	Map data	DVD
		Updated data	DVD+LTE

FOT situations







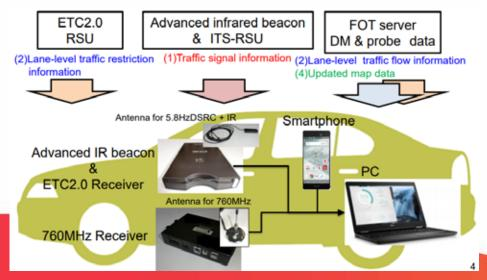


Semi-dynamic: Lane-level traffic flow information



Dynamic: Traffic signal information, vehicle location

System for Dynamic Map FOT



Result of Dynamic Map FOT

ü Reports were created as result of FOT. <u>http://en.sip-adus.go.jp/rd/</u>

Result of the SIP-adus



TOP ABOUT US SERVICE

CASE STUDIES NEWS COMPANY

CONTACT JP EN

FAQ

SERVICE

Provided Service / Current Development Status

As at the end of March 2019, we have completed the initial preparation of data for 29,205 km of expressways and highways across Japan and provide the data for a fee. To deal with newly extended or altered roads, we have started preparing updated data. For ordinary roads, we assume that data preparation starts from densely populated areas.

Expressways and Highways Across Japan

We have completed the initial preparation of data for 29,205 km (link length) of expressways and highways across the country, and have begun providing this data for a fee since the end of March 2019. This data is now being used for highly accurate navigation, ADAS and automated driving applications by OEMs in and outside Japan. (The data is provided via map data providers.) We have also started preparing data for expressways and highways opened after our initial data preparation set, and this data will enter the market at the end of September 2019 (for expressways opened before the end of March 2019). We will also progressively update data for newly extended or repaired roads.



ü Created a company (DMP) to produce base map.

Start providing map data for expressways and highways from Mar. 2019. (total 29,205km)

Automated vehicle with DMP data have already released.

https://www.dynamic-maps.co.jp/en/index.html

2. Ongoing activities within the 2nd Phase

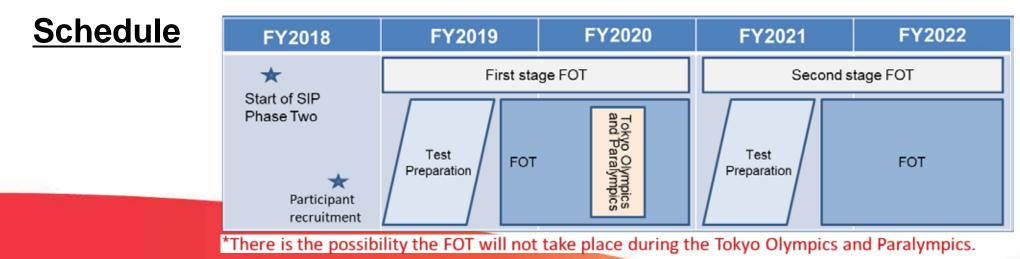
Tokyo Waterfront City Area FOT

Test Participants:

For a wide variety of people including overseas OEM, parts and system suppliers, universities, research organizations and venture companies.

Period:

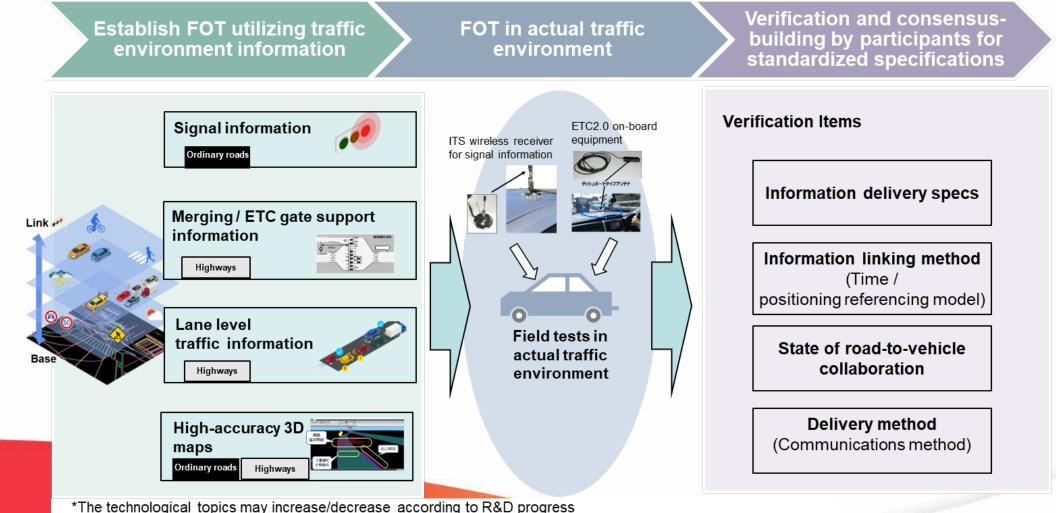
- 1st stage field operational test (2019 to2020)
- Ø Field tests of necessary cooperative infrastructure technologies to achieve level 4 autonomous driving on freeways and ordinary roads.
- 2nd stage field operational test (2021 to 2022)
 - Ø Modifications to the cooperative infrastructure technologies that came to light in the 1st stage FOT
- Ø Field operational testing for new R&D issues in preparation to establish a test environment for the legacy cooperative infrastructure system



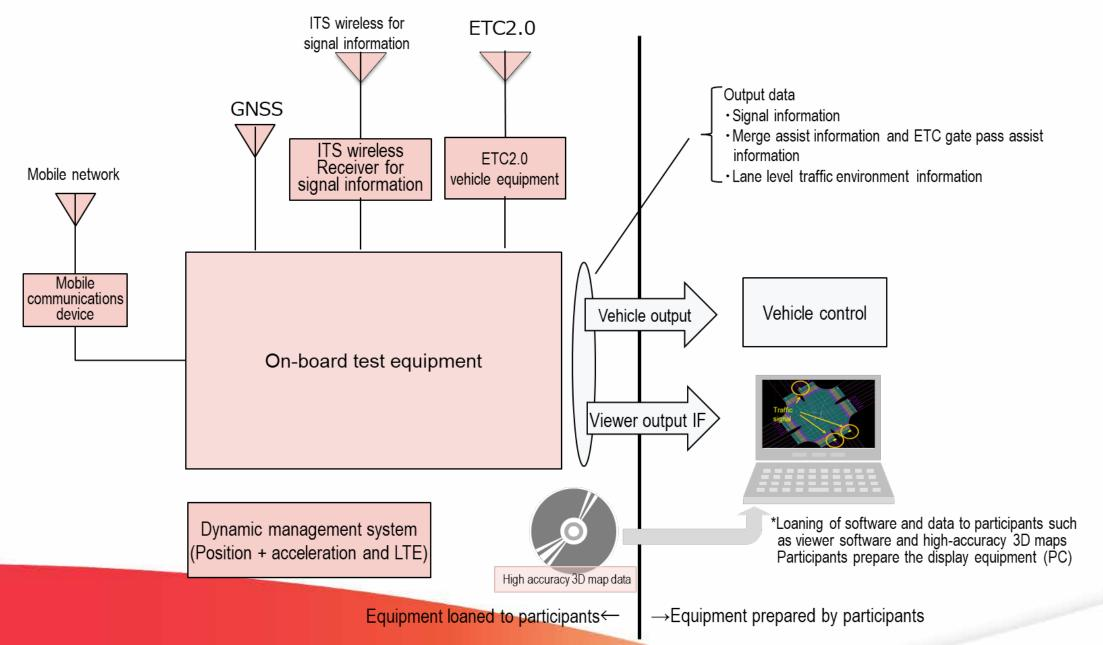
Tokyo Waterfront City Area FOT

Objective:

The purpose of the FOT and consensus-building is to create standardized specifications for how information is delivered, how to link information and information delivery specifications by establishing a test environment utilizing traffic environment information.



Overview of the test equipment



Participants for the FOT (-2020)

AISAN TECHNOLOGY CO., LTD. Valeo Co., Ltd. SB Drive Corp. **Epitomical Limited** Kanazawa University **Continental Automotive Corporation** Saitama Institute of Technology JTECT CORPORATION SUZUKI MOTOR CORPORATION SUBARU CORPORATION Sompo Japan Nipponkoa Insurance Inc. DAIHATSU MOTOR CO., LTD. Chubu University Tier IV, Inc

TOYOTA MOTOR CORPORATION Nagoya University NISSAN MOTOR CO., LTD. **BMW** Group Hino Motors, Ltd. Field auto Inc. Volkswagen Group **Bosch Corporation** Honda Motor Co., Ltd. Mazda Motor Corporation MITSUBISHI MOTORS CORPORATION Mitsubishi Electric Corporation Meijo University Mercedes-Benz Co., Ltd.

28 participants (31 May 2019)

3. For further international collaboration

For further international collaboration

- ü Actively participating standardization activities.
 - Ø ISO (TC204/WG3 and other WGs)
 - Ø ISO17572-4 (Precise relative location referencing profile will be published soon!)
 - SIP-adus is planning to use this standard at the FOT next year
 - Ø OADF (Open AutoDrive Forum) meeting
 - ü participate as a Steering Committee member
 - SIP-adus is thinking about using some OADF members' standards at the FOT

- ü The activities of SIP-adus are Open basis
 - **Ø** Focus on FOTs with real data
 - Ø Open the results of the project (on web, workshops, etc.)

For further international collaboration

- **ü** SIP-adus Workshop (in Tokyo, Japan)
 - **Ø** We will hold the workshop from 12th to 14th Nov. in Tokyo this year
 - Ø All the presentation and the discussion will be held "in English"
 - Maintensip-adus.go.jp/evt/workshop2019/





SIP-adus Workshop is a global cooperative activity to resolve the challenges to implement Automated Driving Systems, through debate among international experts. The event will consist of focused sessions open to the public and breakout workshops for experts.



November 12 - 14, 2019

Tokyo International Exchange Center

Tokyo Academic Park, 2-2-1 Aomi, Koto-ku, Tokyo 135-8630 Japan

3 minutes from "Tokyo International Cruise Terminal" station on New Transit "Yurikamome" line (Shimbashi Station <-> Toyosu Station) 15 minutes from "Tokyo Teleport" station on "Rinkai" line (Shinkiba station <-> Osaki station)

Venue

Smart Mobility, Empowering Cities

Thank you! snakajo@csis.u-tokyo.ac.jp