ITS World Congress in Melbourne 2016 SIS26 – Digital Infrastructure for Automated Vehicles : challenges and international collaboration

Dynamic Map Development in SIP-adus

Cross-Ministerial Strategic Innovation Promotion Program Innovation of Automated Driving for Universal Services

> October 12, 2016 Ryota Shirato

Member of System Implementation WG, SIP-adus (Nissan Motor Company)

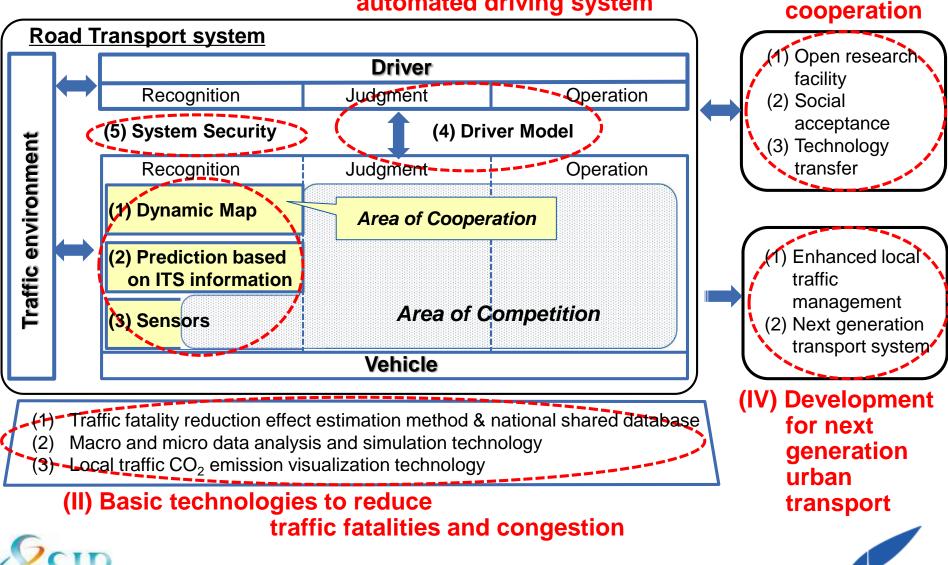


Scope of SIP-adus

(I) Development and verification of

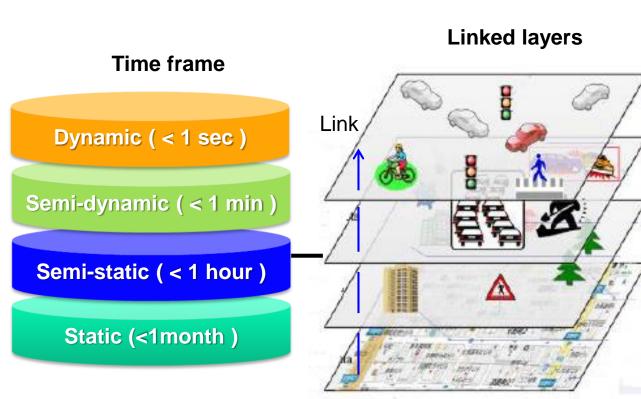
automated driving system

(III) International



Dynamic Map

Hierarchical structure of digital 'Map' layered by time frame



Basic Map

Information through V to X

- surrounding vehicles
- pedestrians
- timing of traffic signals

Traffic Information

- accidents
- congestion
- local weather

Planned and forecast

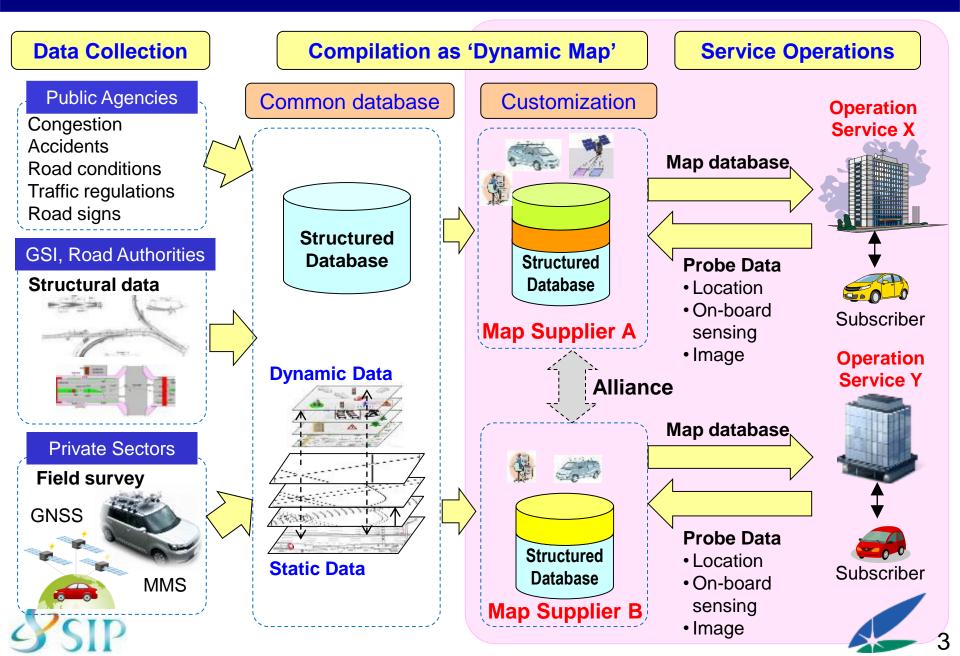
- traffic regulations
- road works
- weather forecast

Basic Map Database

- Digital cartographic data
- Topological data with unique
- Road Facilities



Framework for Dynamic Map



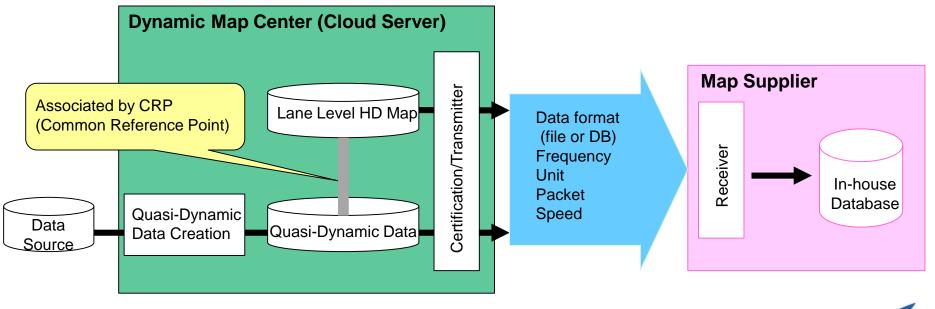
FY2016 Activity

]
	Design and Operation of HD Map	Dynamic Data Utilization	Dynamic Map Application
FY2014	First Trial of Lane Level HD Map		Use-Case Study
FY2015	Compilation of Data Spec and Guideline of HD map	Study of Probe Data Utilization Roadmap	Prototyping of Dynamic Map Data and Data Viewer
FY2016	Upgrading of Lane Level HD Map - Measurement and Editing Study of 'Dynamic Map Center' - Updating HD Map - Delivery - Aggregation/Creation of Quasi-Dy Construction of 'Dynamic Map Center	namic Data	Function and Cost Study of 'Dynamic Map Center' - 'Dynamic Map Center' Function - Operation Cost of HD Map
on and after FY2017	Nationwide Updating FOT Standardization Realization Dynamic Map Implementation		
SSIP			4

Dynamic Map Center

Providing HD Static/Quasi-Dynamic data to Map Supplier
 Creating Quasi-Dynamic data and associating with HD Map

Studying System Configuration and Detailed Specification Establishing Temporary 'Dynamic Map Center' in the Cloud







Dynamic Map Planning Co Ltd.

Investing Company

Investing Companies	Investment Ratio
MITSUBISHI ELECTRIC CORPORATION	18%
ZENRIN CO., LTD.	17%
PASCO CORPORATION	17%
AISAN TECHNOLOGY CO., LTD.	6%
INCREMENT P CORPORATION	6%
TOYOTA MAPMASTER INCORPORATED	6%
ISUZU MOTORS LIMITED	3.3%
SUZUKI MOTOR CORPORATION	3.3%
TOYOTA MOTOR CORPORATION	3.3%
NISSAN MOTOR CO., LTD.	3.3%
HINO MOTOR CO., LTD.	3.3%
FUJI HEAVY INDUSTRIES LTD.	3.3%
HONDA MOTOR CO., LTD.	3.3%
MAZDA MOTOR CORPORATION	3.3%
MITSUBISHI MOTORS CORPORATION	3.3%



Dynamic Map Planning Co Ltd.

Objectives

- Contribute to create new industries and services by having public and private sectors closely working together
- Study the methodologies of developing and operating High-precision 3D map data for expressways and general roads (Cooperative Areas of the Dynamic Map ("Dynamic Map")) required to achieve the Automated Driving and ADAS system by working with automotive manufacturers and relevant authorities
- Study on the feasibility of business, supported by the initiatives of permanent map provision, toward the prompt practical use of Automated Driving and ADAS system

Establishment

June 2016

Mission

Judge the feasibility of common platform on high precision location information targeting expressways and general roads in Japan

Capital

300 million yen





3nd SIP-adus Workshop on Connected and Automated Driving Systems

- **Date:** November 15-17, 2016
- Venue: Tokyo International Exchange Center
- **Topics:**
- 1. <u>Dynamic Map</u>
 - **2. Connected Vehicles**
 - 3. Human Factors
 - 4. Impact Assessment
 - **5. Next Generation Transport**
 - 6. Security
 - 7. Regional Activities & FOTs
- **Program:** Plenary sessions
 - Breakout workshops





